

Land East of Hardwick, South Cambridgeshire Hill Residential and Chivers Farms (Hardington) LLP

0 400 m

Figure 1: Site location

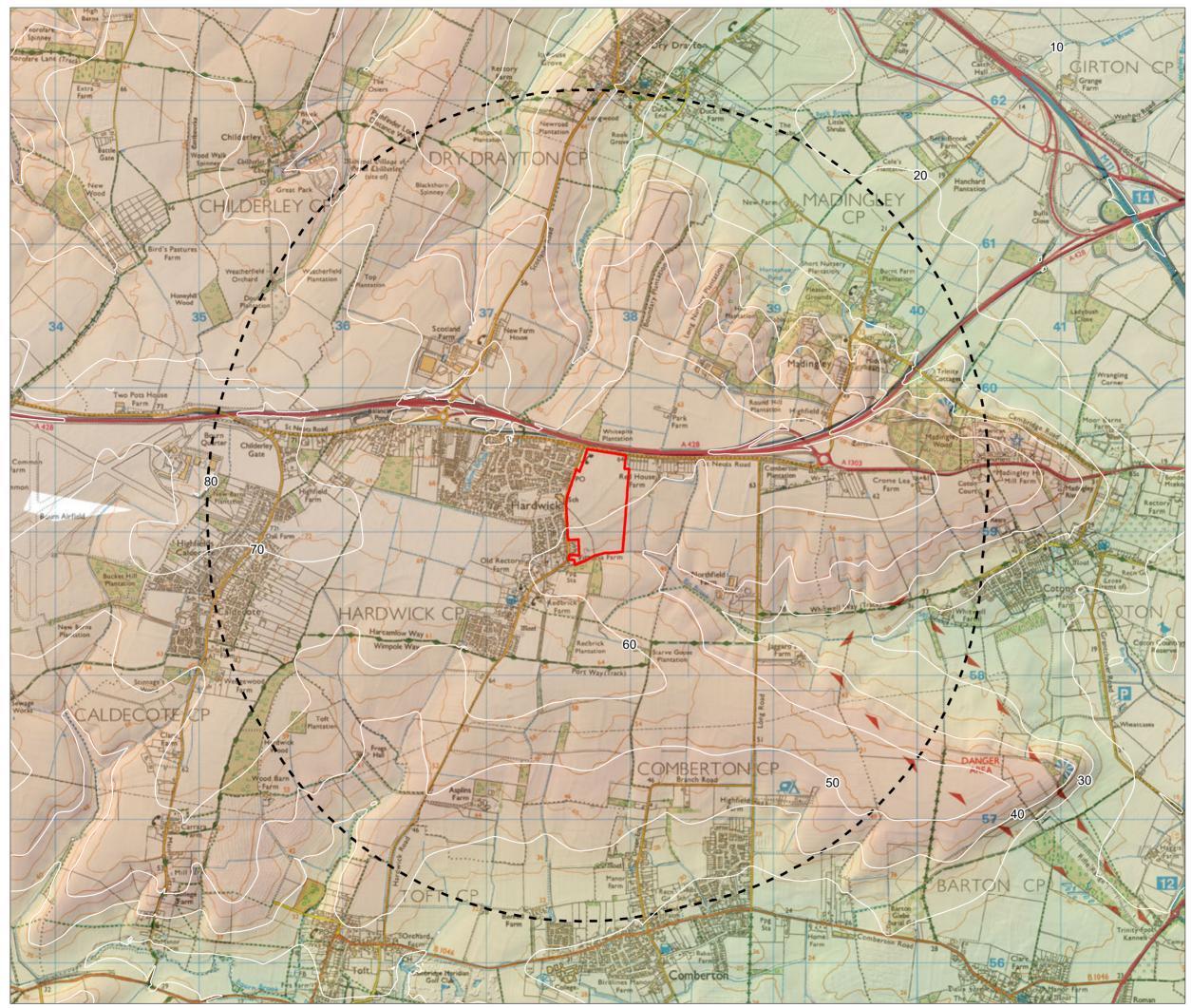
Dwg no/239105/01	Revision	
Status	27 February 2025	
Scale: 1:10,000 @A3	Drawn by: JC	Checked by: TF

Contains OS data © Crown copyright and database rights 2025. Licensed under the Open Government Licence v3.0. Licence No. AC0000849896

Copyright torandco limited, 2025



Everdene House Deansleigh Road Bournemouth BH7 7DU



2.5km study area

Land East of Hardwick, South Cambridgeshire Hill Residential and Chivers Farms (Hardington) LLP

) 1,000 m

Figure 2: Topography

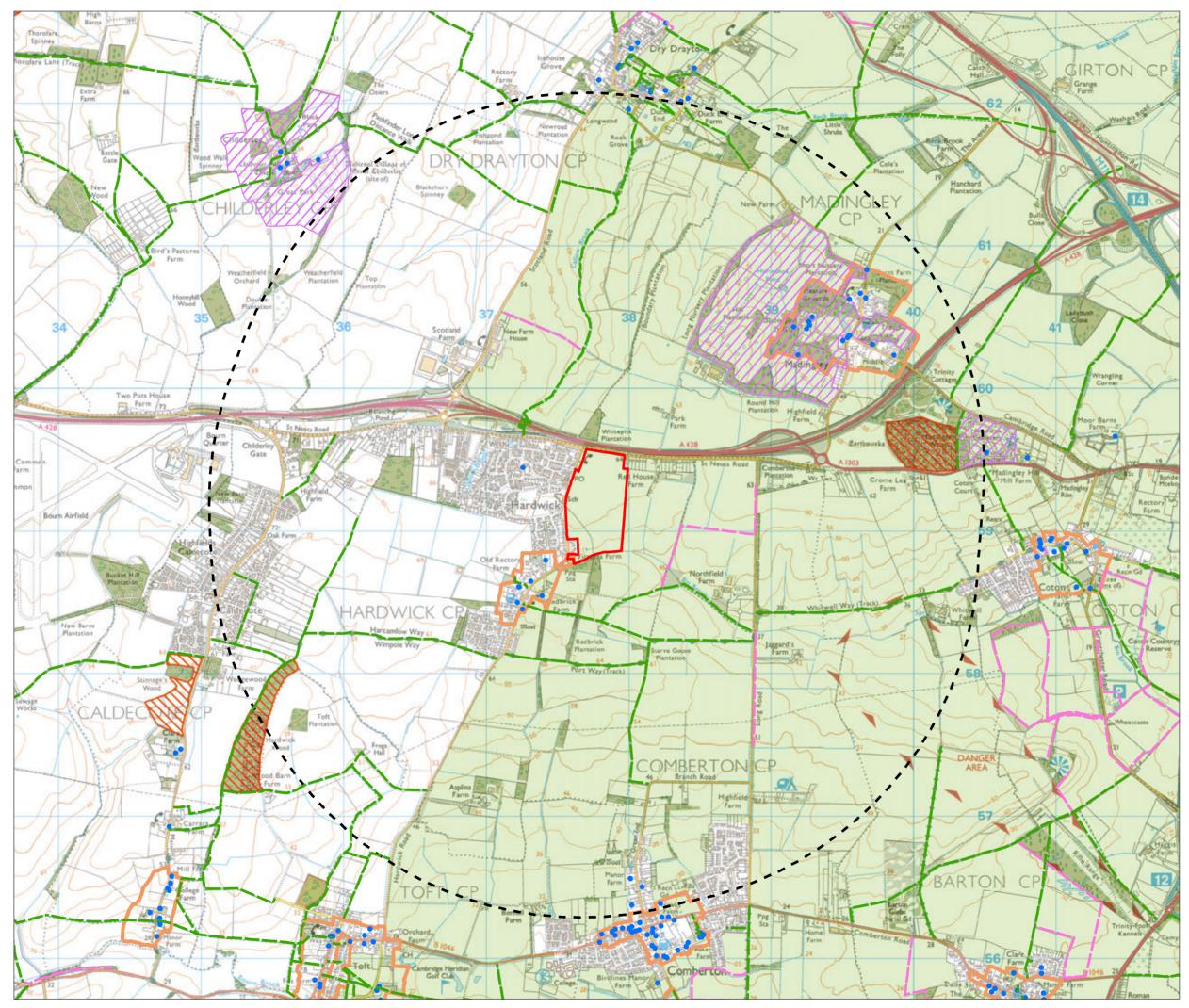
Dwg no/239105/02	Revision	
Status	27 February 2025	
Scale: 1:25,000 @A3	Drawn by: JC	Checked by: TF

Contains OS data © Crown copyright and database rights 2025. Licensed under the Open Government Licence v3.0. Licence No. AC0000849896

Copyright torandco limited, 2025



Everdene House Deansleigh Road Bournemouth BH7 7DU



- Site boundary
- 2.5km study area
 - Woodland
- -- Rights of way
- Permissive footpaths
- Listed buildings
 - Registered parks and gardens
- Ancient woodland
- Site of Special Scientific Interest
 - Green belt
 - Conservation areas

Land East of Hardwick, South Cambridgeshire Hill Residential and Chivers Farms (Hardington) LLP

1,000 m

 \square

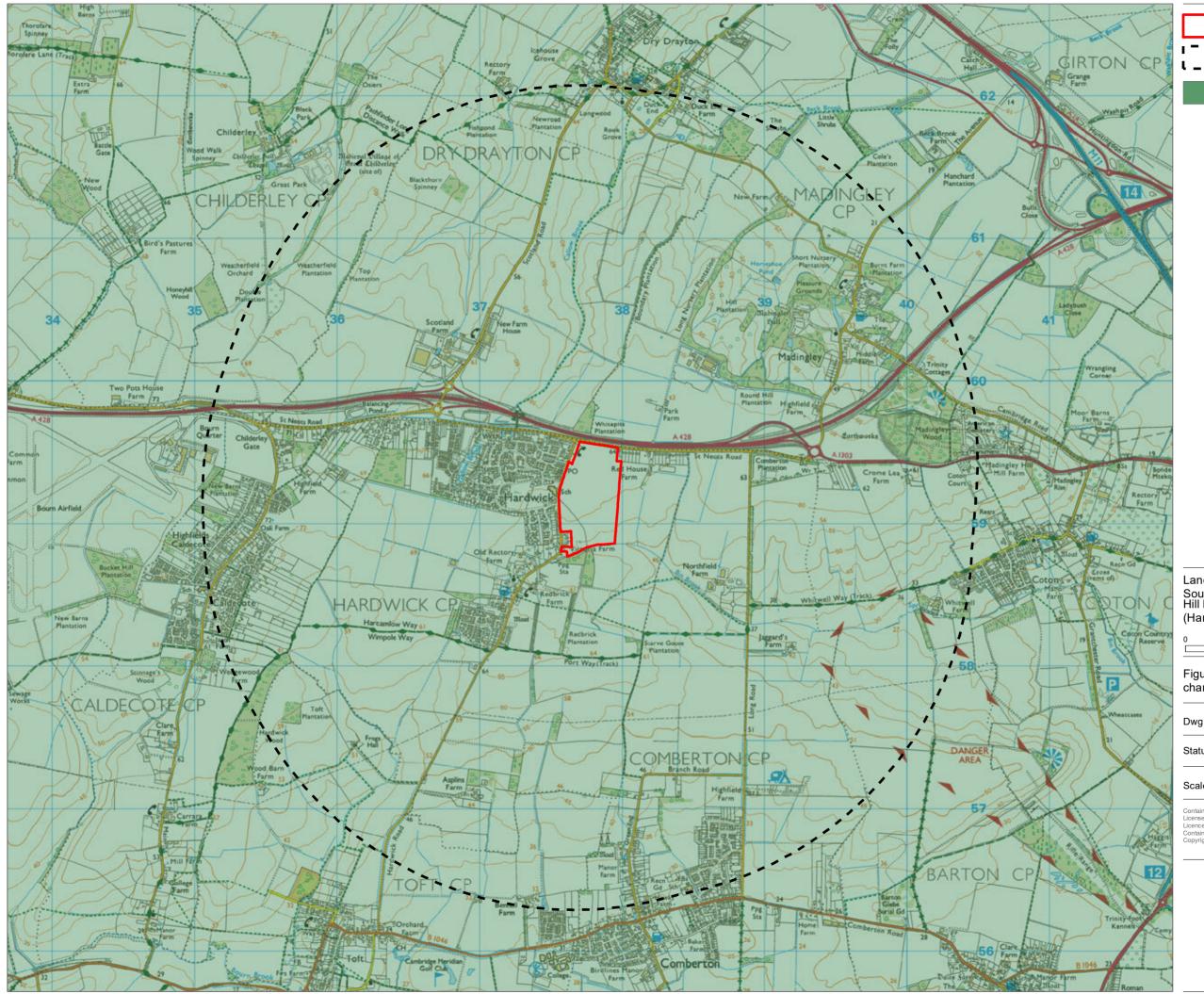


Dwg no/239105/003	Revision	
Status	27 February 2025	
Scale: 1:25,000 @A3	Drawn by: JC	Checked by: TF
Contains OS data © Crown copyright and Licensed under the Open Government Lic- Licence No. AC0000849896 © Natural England copyright. Contains Orc Crown copyright and database right 2025	ence v3.0.	

 O'Witsorie England copyright. Contains public sector information licensed under the Open Government Licence v3.0. Copyright torandco limited, 2025



Everdene House Deansleigh Road Bournemouth BH7 7DU



2.5km study area

Bedfordshire and Cambridgeshire Claylands

Land East of Hardwick, South Cambridgeshire Hill Residential and Chivers Farms (Hardington) LLP

1,000 m



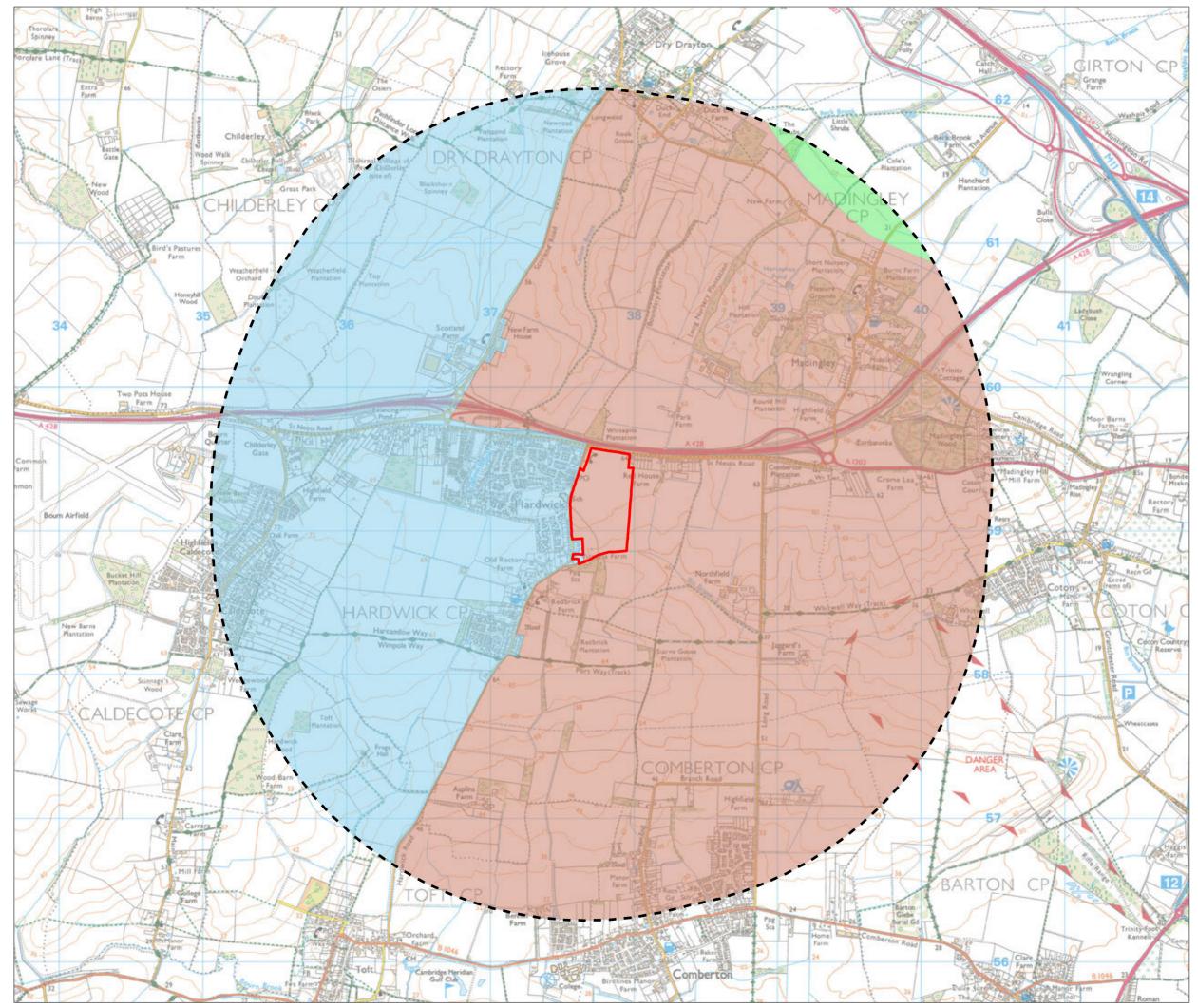
Figure 4: National landscape character areas

Dwg no/239105/004	Revision		
Status	27 February 2025		
Scale: 1:25,000 @A3	Drawn by: JC	Checked by: TF	

Contains OS data © Crown copyright and database rights 2025. Licensed under the Open Government Licence v3.0. Licence No. ACC0000849896. © Natural England copyright. Contains Ordnance Survey data Copyright torandco limited, 2025



Everdene House Deansleigh Road Bournemouth BH7 7DU



2.5km study area

Western Claylands (Cambridge Landscape guidelines 1991)

Claylands: 5A. Western Claylands

Fen Edge: 2A. Western Fen Edge

Land East of Hardwick, South Cambridgeshire

Hill Residential and Chivers Farms (Hardington) LLP

1,000 m



Figure 5: Local landscape character areas

Dwg no/239105/005	Revision		
Status	27 February 2025		
Scale: 1:25,000 @A3	Drawn by: JC	Checked by: TF	

Based upon the 2021 Ordnance Survey 1:25,000 colour raster map with the permission of the Ordnance Survey on behalf of Her Majesty's Stationery Office, © Crown copyright. Licence No. 100019980. Data sources: LOA Design, Cambridge Green Belt Study 2015. Cambridge Landscape guidelines 1991

Copyright Terence O'Rourke Ltd, 2021



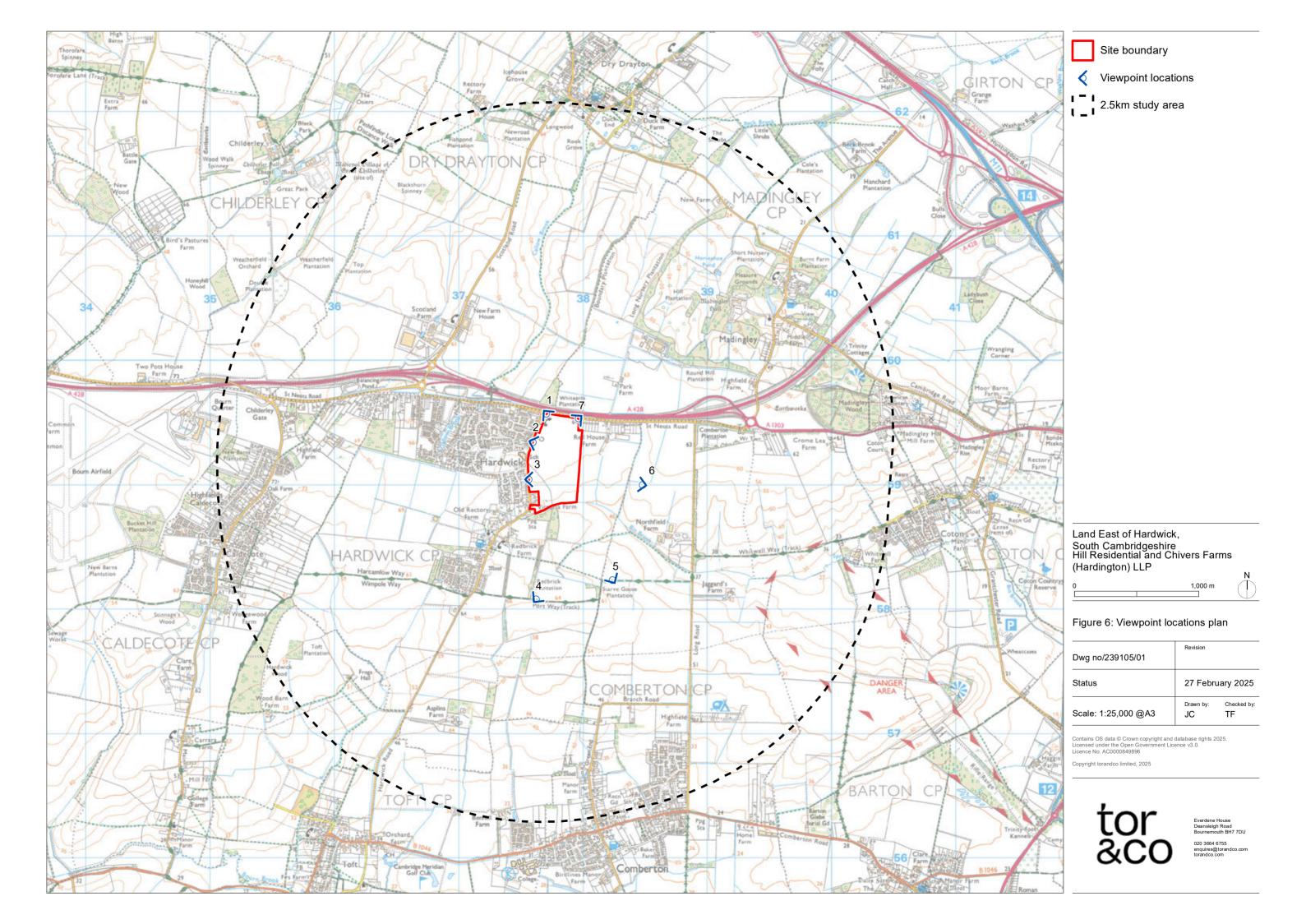
LONDON 23 Heddon Street London W1B 4BQ

BIRMINGHAM Enterprise House 115 Edmund Street Birmingham B3 2HJ

BOURNEMOUTH Everdene House Deansleigh Road Bournemouth BH7 7DU

TELEPHONE 020 3664 6755

www.torltd.co.uk





Land East of Harwick, South CambridgeshireOS ref:537657,259585Direction of view:SEPrincipal dist:50mCamera:EOS 6DSummer Date&time:28/08/19Hills Residential Ltd., and Chivers Farms (Hardington)LLPEye level:66mAODHorizontal field of view:90°Camera height:1.6m AGLLens:50mm (Canon EF)Winter Date&time:-

Photograph taken from the junction of St. Neots Road and Cambridge Road looking south east towards the site.

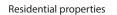



Figure 7.0, Viewpoint 1 December 2021



Land East of Hardwick, South CambridgeshireOS ref:537601,259382Direction of view:EPrincipal dist:10mCamera:EOS 6DSummer Date&time:28/08/19Hills Residential Ltd., and Chivers Farms (Hardington)LLPEye level:65mAODHorizontal field of view:90°Camera height:1.6m AGLLens:50mm (Canon EF)Winter Date&time:-







Land East of Hardwick, South CambridgeshireOS ref:537555,259004Direction of view:EPrincipal dist:10mCamera:EOS 6DSummer Date&time:28/08/19Hills Residential Ltd., and Chivers Farms (Hardington)LLPEye level:60mAODHorizontal field of view:90°Camera height:1.6m AGLLens:50mm (Canon EF)Winter Date&time:-

Cambridge Road

Dense, high hedgerow / hedgerow trees on western boundary of site



Redbrick Plantation



Land East of Hardwick, South CambridgeshireOS ref:537586,258084Direction of view:NPrincipal dist:650mCamera:EOS 6DSummer Date&time:28/08/19Hills Residential Ltd., and Chivers Farms (Hardington)LLPEye level:65mAODHorizontal field of view:90°Camera height:1.6m AGLLens:50mm (Canon EF)Winter Date&time:-

Agricultural barn to the south of St. Neots Road

Vegetation adjacent to drainage ditch, south of public right of way (ref: 114/3)

Hedgerow on northern edge of Harcamlow Way / Whitwell Way



Figure 10.0, Viewpoint 4 December 2021



Land East of Hardwick, South Cambridgeshire

 Hills Residential Ltd., and Chivers Farms (Hardington)LLP
 Eye level: 56mAOD
 Horizontal field of view: 90° Camera height: 1.6m AGL Lens: 50mm (Canon EF)
 Winter Date&time:

OS ref: 538257,258259 Direction of view: E Principal dist: 700m Camera: EOS 6D

Summer Date&time: 28/08/19





Land East of Hardwick, South CambridgeshireOS ref:538471,259029Direction of view:EPrincipal dist:510mCamera:EOS 6DSummer Date&time:28/08/19Hills Residential Ltd., and Chivers Farms (Hardington)LLPEye level:56mAODHorizontal field of view:90°Camera height:1.6m AGLLens:50mm (Canon EF)Winter Date&time:-



Figure 12.0, Viewpoint 6 December 2021



Land East of Harwick, South CambridgeshireOS ref:537979,259535Direction of view:EPrincipal dist:10mCamera:EOS 6DSummer Date&time:28/08/19Hills Residential Ltd., and Chivers Farms (Hardington)LLPEye level:63mAODHorizontal field of view:90°Camera height:1.6m AGLLens:50mm (Canon EF)Winter Date&time:-

Residential property on Cambridge Road

Photograph taken from St Neot's Road (adjacent to property no. 75) looking south west towards the site.





