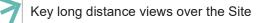


© The Landscape Partnership Ltd Reproduced from the Ordnance Survey map with the permission of the controller of Her Majesty's Stationery Office. Licence number: AL 100002205. © CROWN COPYRIGHT. Key

Site boundary

Approximate zone of visual infuence of the Site





Fragmented/filtered views towards the Site



Local ridgeline



Landscape and visual connectivity with the Site



Photopanel Locations



Public Footpath



Public Bridleway



6 Public Byway

B19084 - Hauxton

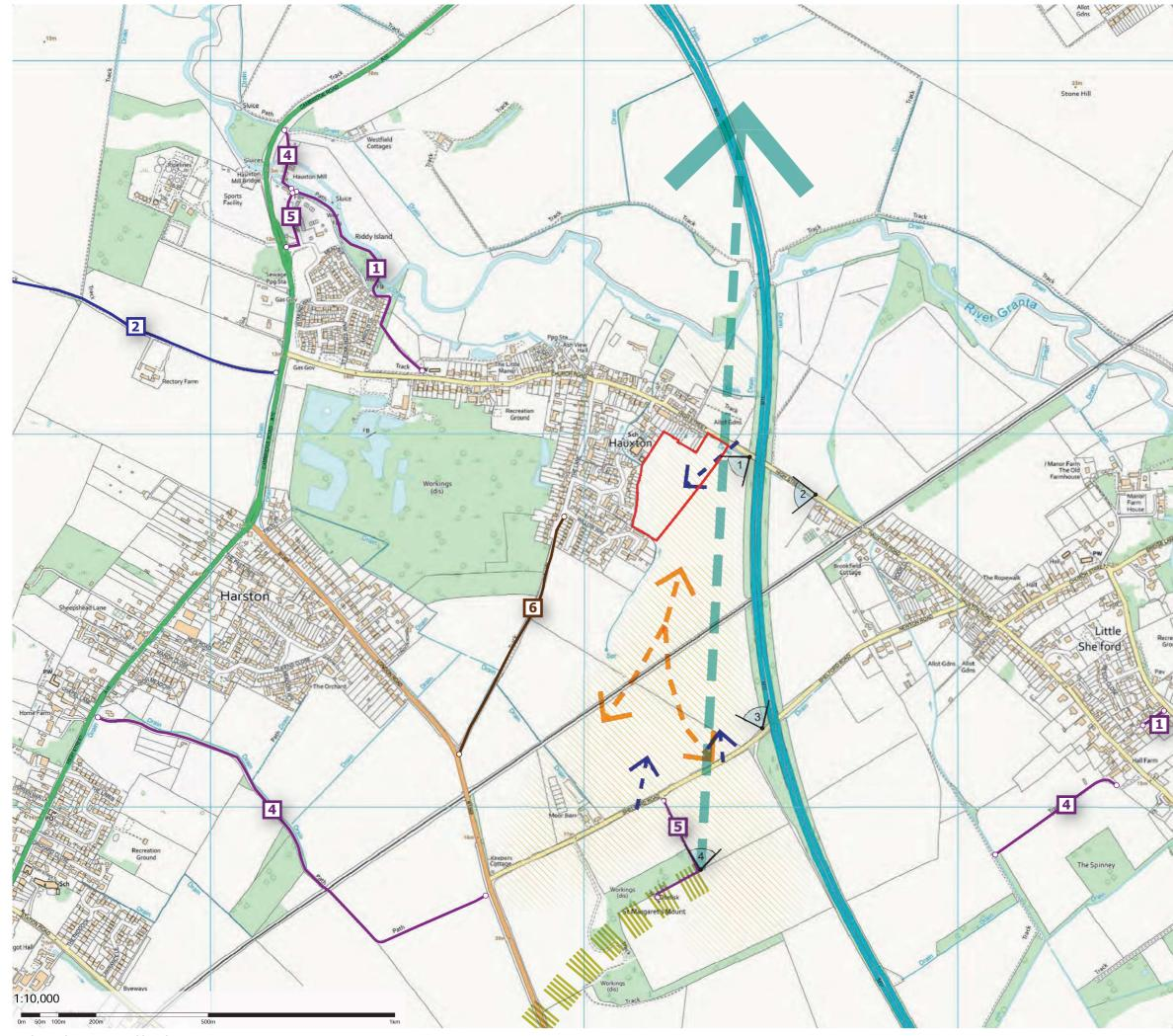
Visual Envelope, Context and Viewpoint Locations

Figure 04

Scale: 1:10,000

November 2021





© The Landscape Partnership Ltd Reproduced from the Ordnance Survey map with the permission of the controller of Her Majesty's Stationery Office. Licence number: AL 100002205. CROWN COPYRIGHT.



Key

Site boundary

Approximate zone of visual infuence of the Site



Key long distance views over the Site



Fragmented/filtered views towards the Site



Local ridgeline



Landscape and visual connectivity with the Site



Photopanel Locations



1 Public Footpath





Recreatio

6 Public Byway

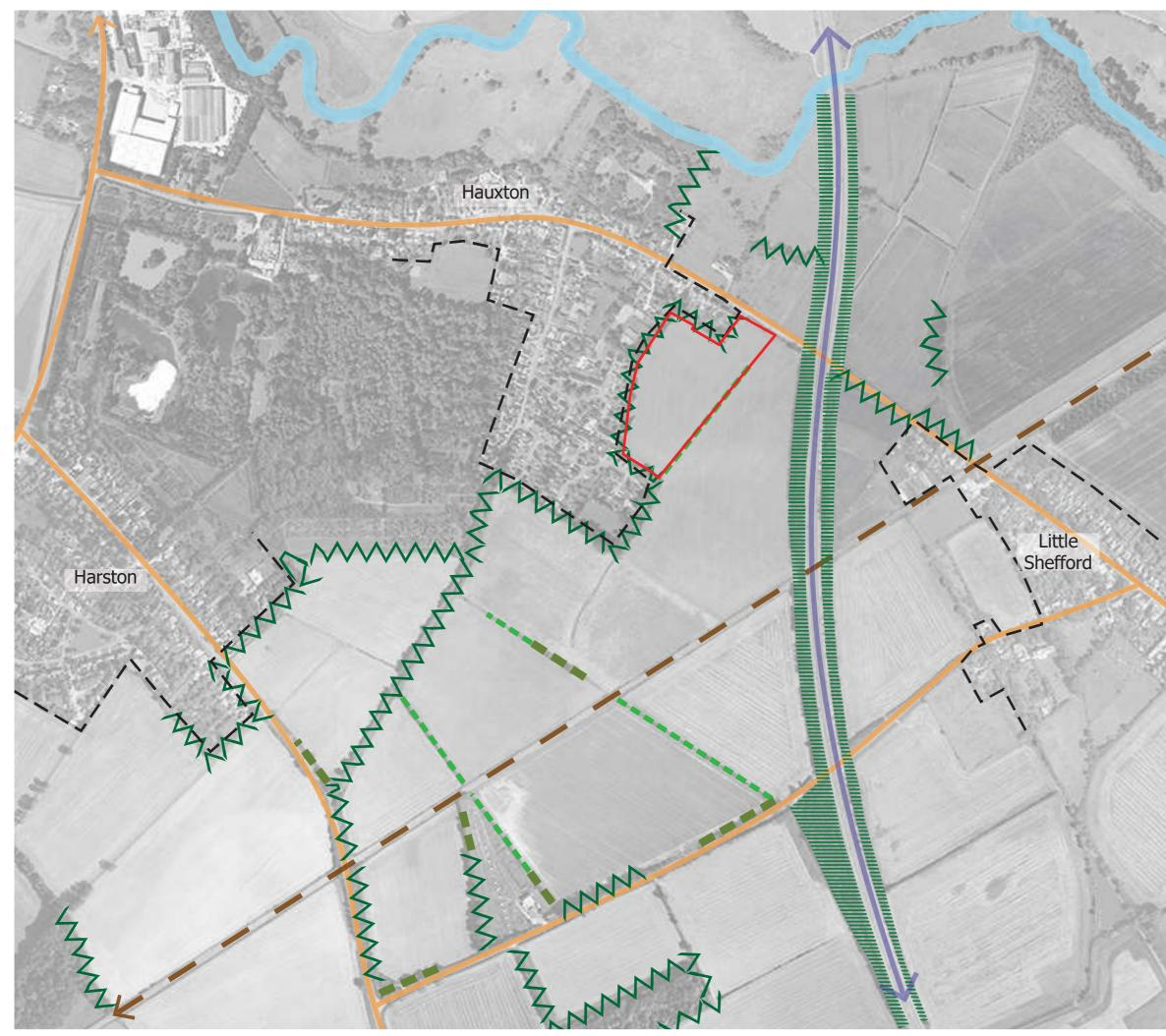
B19084 - Hauxton

Visual Envelope, Context and Viewpoint Locations

Figure 04 Scale: 1:10,000

November 2021









Site boundary

Settlement edge providing enclosure



M11 motorway separating Hauxton from Little Shelford

Key routes around the Site



Cambridge railway line



River Cam



7

Motorway embankment with vegetation providing strong enclosure



Key vegetation providing good visual enclosure



Existing vegetation providing enclosure but with some visual permeability



Hedgerow vegetation providing additional filtering of views

B19084 - Hauxton

Site Appraisal

Figure 05 Scale: NTS November 2021



Landscape and Visual Appraisal and Green Belt Review


for

Land to South of High Street, Hauxton, Cambridgeshire

on behalf of

Redrow Homes Limited

Figure 06: Photopanels Viewpoints 1-4





Location map: Viewpoint 1

Viewpoint 1: View looking south west towards the site from High Street

	B19084 Ha	auxton, Cambs	5			
	Context Only	Panorama			Rev. By Ckd Date	Details
000°06'34"E			Date:	11/2021	tholond	concert e archin
orama - Cylindrical / 47.5% @ A3	Drawn By:	SE	Checked By	: WW		scape partnership



Camera and sensor	Sony (ILCE-7M2)	Weather
Lens	Sony 50mm (SEL50F18F)	Date
Horizontal Field of View	39.6°	Camera Height
Vertical Field of View	27°	Eye Level

Clear and Sunny	Direction of view towards site	SW
2019/10/02	Distance: nearest site boundary / feature	65m
1.6m	Coordinates (Easting/Northing)	52°08'49"N
	Visualisation Type / Projection/Enlargement	Type 1 / Sir

overhead bridge across the High Street (the Site is cated 80m beyond this bridge to the south/left)






Location map: Viewpoint 2

Viewpoint 2: View looking North West along Hauxton Road/ High Street from the North Western end of Little Shelford

	B19084 Ha	auxton, Cambs	5			
	Context Only	/ Panorama			Rev. By Ckd Date	Details
000°06′44″E			Date:	11/2021		
orama - Cylindrical / 47.5% @ A3	Drawn By:	SE	Checked By	: WW	Ineland	scape partnership



Camera and sensor	Sony (ILCE-7M2)	Weather	Clear and Sunny	Direction of view towards site	ENE
Lens	Sony 50mm (SEL50F18F)	Date	2019/10/02	Distance: nearest site boundary / feature	265m
Horizontal Field of View	39.6°	Camera Height	1.6m	Coordinates (Easting/Northing)	52°08′45″N
Vertical Field of View	27°	Eye Level		Visualisation Type / Projection/Enlargement	Type 1 / Sir






Location map: Viewpoint 3

Viewpoint 3: View looking north west towards the Site from Shefford Road immediately to the west of the motorway embankment

	B19084 Ha	auxton, Cambs	6			
	Context Only	/ Panorama			Rev. By Ckd Date	Details
000°06'36"E			Date:	11/2021	the level	
orama - Cylindrical / 47.5% @ A3	Drawn By:	SE	Checked By	: WW	Ineland	scape partnership



Camera and sensor	Sony (ILCE-7M2)	Weather	Clear and Sunny	Direction of view towards site	N
Lens	Sony 50mm (SEL50F18F)	Date	2019/10/02	Distance: nearest site boundary / feature	580m
Horizontal Field of View	39.6°	Camera Height	1.6m	Coordinates (Easting/Northing)	52°08′25″N
Vertical Field of View	27°	Eye Level		Visualisation Type / Projection/Enlargement	Type 1 / Si





Location map: Viewpoint 4

Viewpoint 4: View looking north towards Site from dog-leg in public footpath leading to the obelisk on St Margaret's Mount

	B19084 Ha	auxton, Cambs	6			
	Context Only	/ Panorama			Rev. By Ckd Date	Details
000°06'26"E			Date:	11/2021	the	
orama - Cylindrical / 47.5% @ A3	Drawn By:	SE	Checked By	WW	Inelands	scape partnership



Camera and sensor	Sony (ILCE-7M2)	Weather	Clear and Sunny	Direction of view towards site	N
Lens	Sony 50mm (SEL50F18F)	Date	2019/10/02	Distance: nearest site boundary / feature	880m
Horizontal Field of View	39.6°	Camera Height	1.6m	Coordinates (Easting/Northing)	52°08'13"N
Vertical Field of View	27°	Eye Level		Visualisation Type / Projection/Enlargement	Type 1 / Si