## Landscape and Visual Appraisal and Green Belt Review

for

### Land to South of High Street, Hauxton, Cambridgeshire

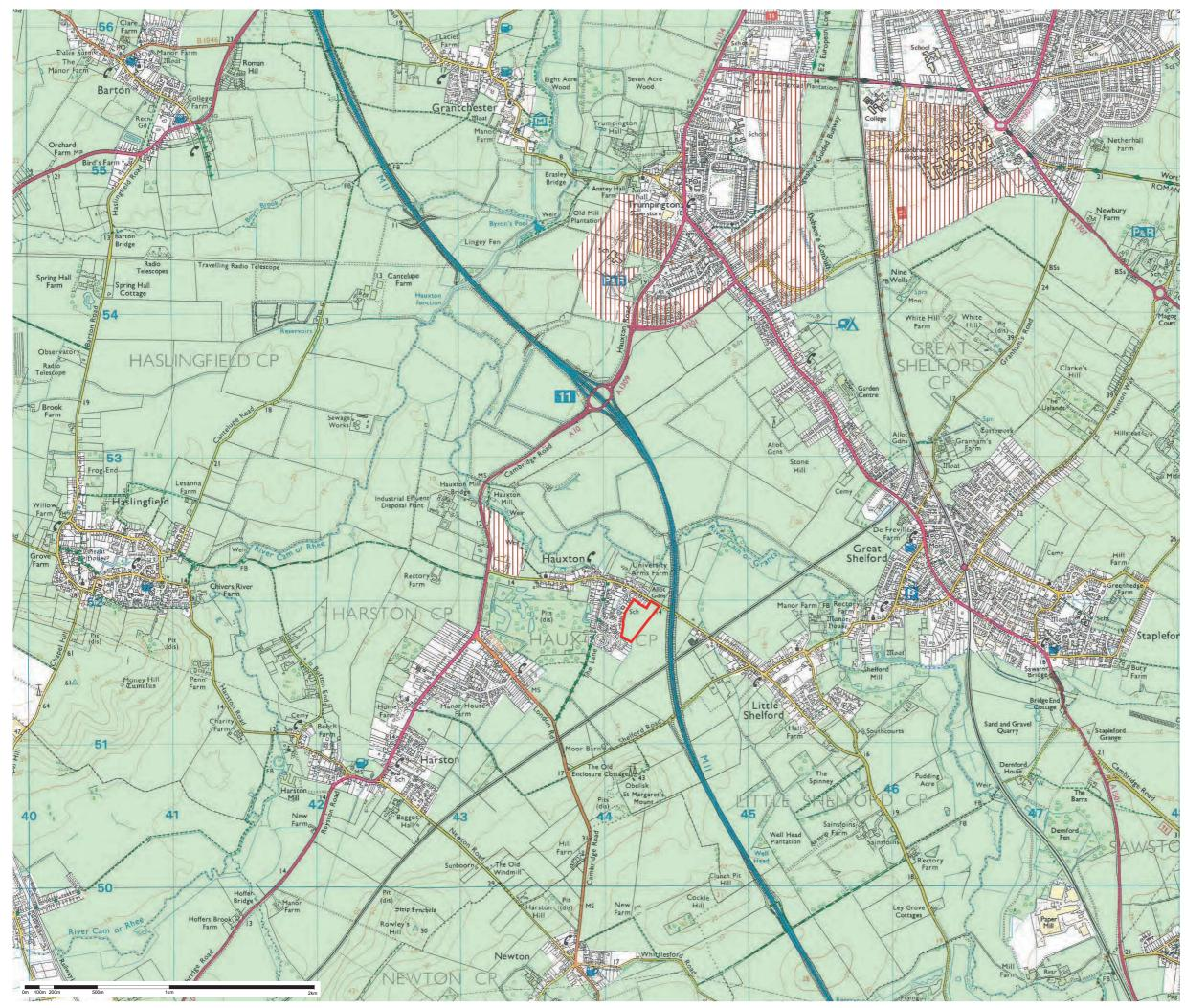
on behalf of

**Redrow Homes Limited** 

Supporting Figures and Photographs

November 2021





© The Landscape Partnership Ltd Reproduced from the Ordnance Survey map with the permission of the controller of Her Majesty's Stationery Office. Licence number: AL 100002205. © CROWN COPYRIGHT.



Site boundary



Green Belt

Developments under construction/ permitted or recently completed

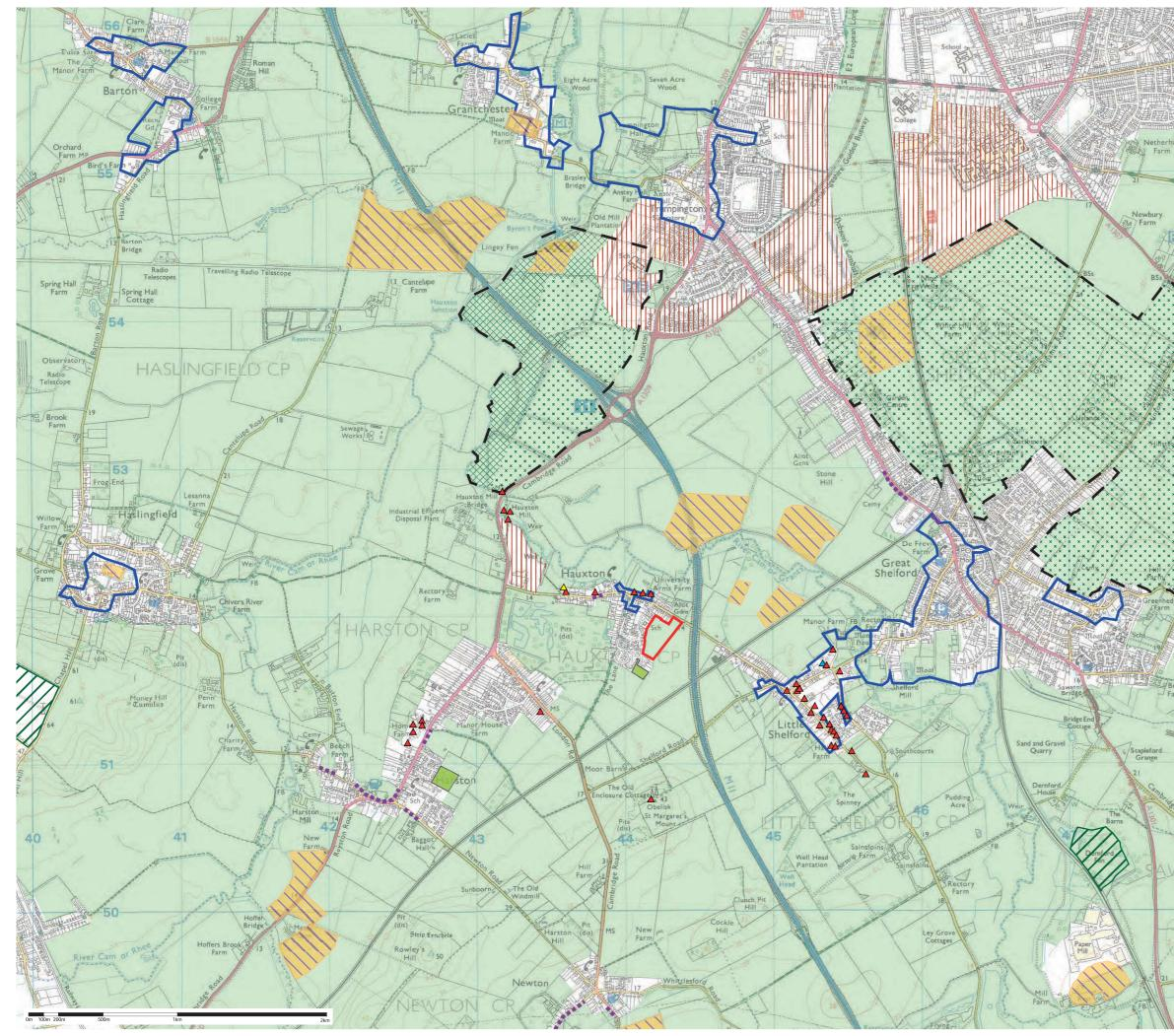
#### B19084 - Hauxton

Site Location Plan

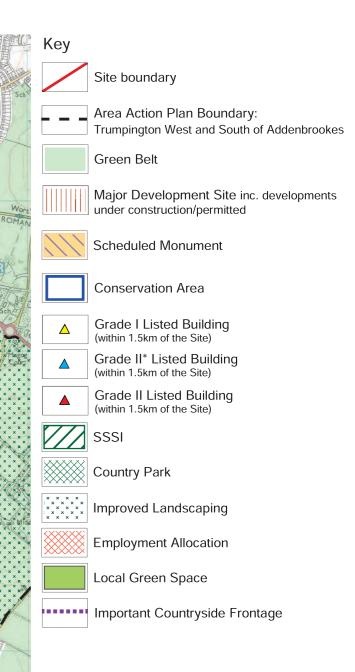
**Figure 01** Scale: 1:25,000 November 2021



# the landscape partnership



© The Landscape Partnership Ltd Reproduced from the Ordnance Survey map with the permission of the controller of Her Majesty's Stationery Office. Licence number: AL 100002205. © CROWN COPYRIGHT.



Data Source:1. South Cambridgeshire Local Plan, Adopted Sept 20182. Cambridgeshire Southern Fringe Area Action Plan 2018

#### B19084 - Hauxton

Landscape Related Policy Context

Figure 02

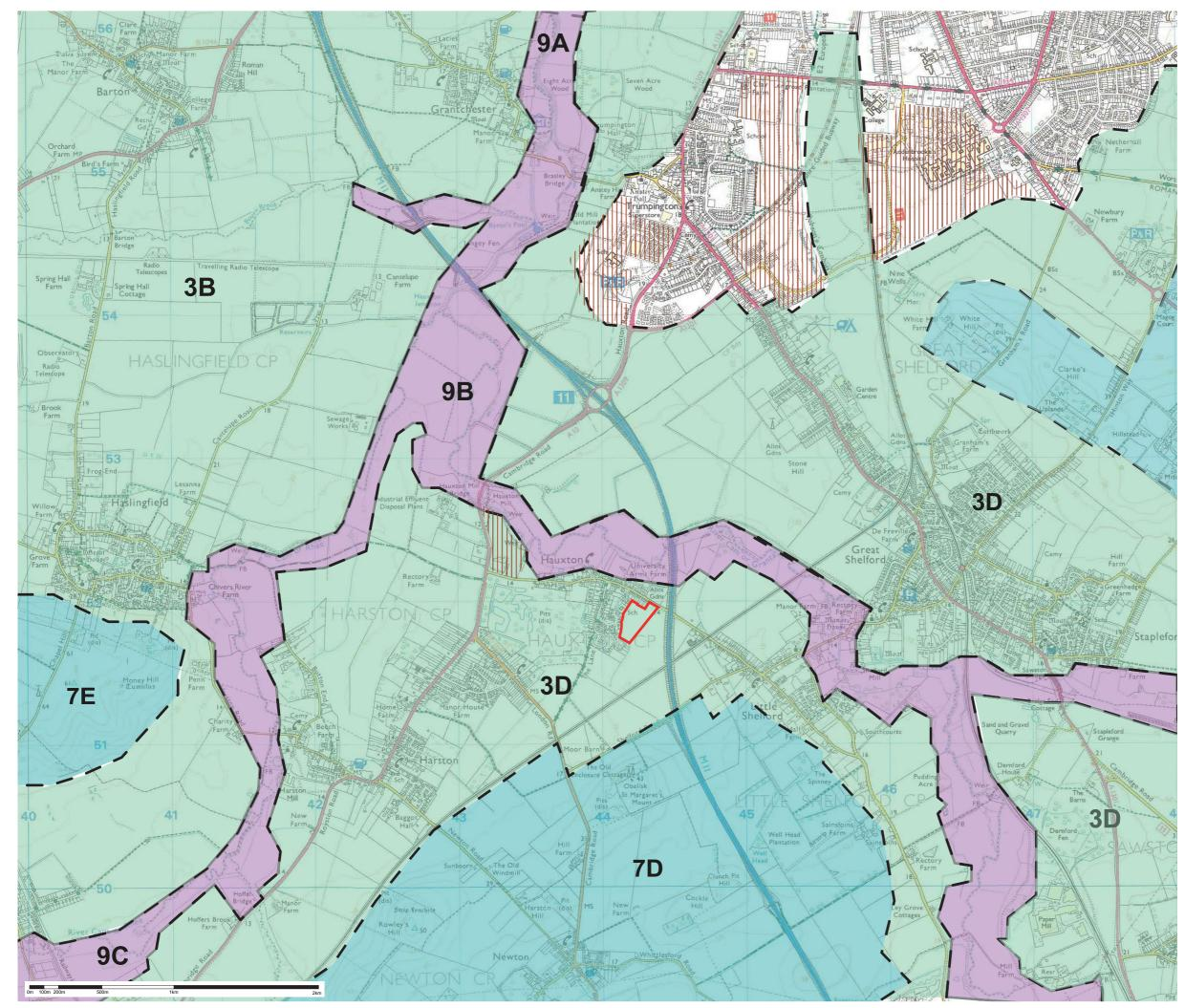
Staplefor

Scale: 1:25,000

November 2021

# $\bigcirc$

## the landscape partnership



© The Landscape Partnership Ltd

Key

Site boundary



Developments under construction/ permitted

#### Landscape Character Areas

	Chalk Hills	7D Newton Chalk Hills 7E Wimpole Ridge Chalk Hills
	Lowland Farms	3B Bourn Tributaries Lowland Farmlands 3D Cam & Granta Tributaries
		Lowland Farmland
	River Valleys	9a Cam River Valley- Cambridge 9B Cam River Valley 9C Rhoo River Valley
_		2



Landscape Character Area Boundary

Data Source: 1. Greater Cambridge Landscape Character Assessment, February 2021

#### B19084 - Hauxton

Local Landscape Character

Figure 03 Scale: 1:25,000 November 2021



the landscape partnership

Reproduced from the Ordnance Survey map with the permission of the controller of Her Majesty's Stationery Office. Licence number: AL 100002205. © CROWN COPYRIGHT.