This form was started at:13/12/2021 16:04:48 This form was completed at:13/12/2021 16:19:21 Internal form classification:N / A

Submit additional site information

All personal information that you provide us is managed in accordance with our Privacy Policy. Please visit our <u>Privacy Notice</u> where you can find out information about how we handle your information and your rights of access.

To complete this submission, you will need:

- · evidence of landowner support
- site address
- a site plan

Are you submitting a new site, submitting an amendment or commenting on an existing submission?

I am submitting a new site



I am submitting an amendment to an existing site submission



I am making a comment on an existing site submission

Contact details

Title (optional)

Pronoun (optional)

First name

stacey

Surname

rawlings

Name of organisation (if applicable) (optional)

Roebuck Land and Planning Ltd

Address line 1 (optional)

Address line 2 (optional)

Address line 3 (optional)

Address line 4 (optional)

Postcode (optional)

Daytime telephone number

Email

Please indicate your status



Landowner contact details Landowner title (optional)

Landowner name

Great Shelford (Ten Acres) Ltd

Landowner organisation (if applicable) (optional)

Landowner organisation address (if applicable) (optional)

Landowner organisation postcode (optional)

Landowner email

Landowner telephone

Is there more than 1 landowner?



Have all landowners been informed of this submission?



Do all landowners support this submission?

No



Are there any issues that would prevent council officers to undertake a site visit?



Amendment to existing site submission

HELAA (Housing and Employment Land Availability Assessment) reference number

40413

If you don't know your reference number, please locate it on the <u>HELAA reference map</u>.

Please provide a brief summary of the proposed amendments to the site

Please change the upper limit of development to 100 units.

This is being proposed to address the HELAA concerns as follows:

A single Highways Access is deemed suitable for up to 100 homes. The red flad should be removed The density has been reduced to respond to the surrounding character.

Has the site boundary changed?



Are you submitting new accompanying evidence for the site?



Are you amending any of the other previous information provided?



Is the site greenfield or previously developed?



No change to previous submission



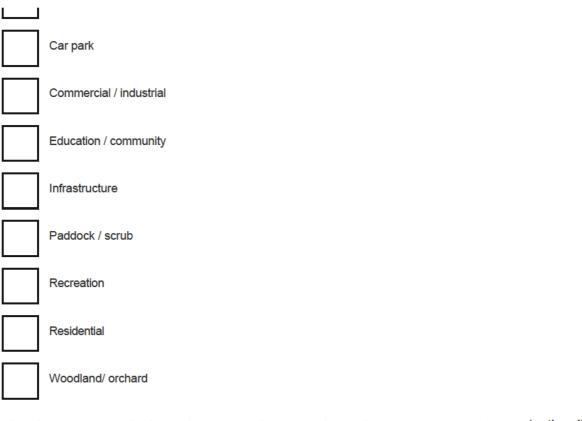
Previously developed land

What is the current use of the site?




No change to previous submission

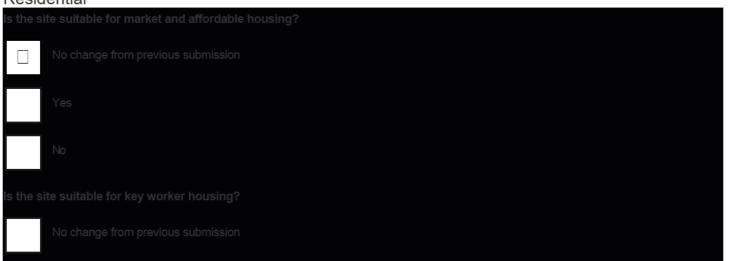
Agricultural land / building



If the site is developed but not currently in use, what was the last use of the site and when did it cease? (optional)



Residential



	Yes
	No
ls the s	ite suitable for older persons housing?
	No change from previous submission
	No
ls the s	ite suitable for residential care homes?
	No change from previous submission
	No
Is the s	ite suitable for student accommodation?
	No change from previous submission
	No
ls the s	ite suitable for custom or self-build?
	No change from previous submission
	No
ls the s	ite suitable for gypsy and traveller pitches?
	No change from previous submission
	No

Is the s	ite suitable for travelling show people pitch?
ii ine si	te is suitable for other forms of housing not mentioned in previous questions, please detail below (optional)

Is there a change to the minimum number of residential units you expect to deliver?



What is the minimum number of residential units you would expect to deliver on the site?

90

Is there a change to the maximum number of residential units you expect to deliver?



What is the maximum number of residential units you expect to deliver on the site?

100

4

Employment

Is the s	ite suitable for office or research and development space?
	No change from previous submission
	Yes
	No
	ite suitable for general industrial uses?
	No change from previous submission
	Yes
	No

Þ

•	
	looking to provide accompanying uses?

|--|

No change from previous submission

Yes

No

Accompanying uses

Are yo	u looking to provide schools or educational facilities on the site?
	No change from previous submission
	Yes
	No

Are you	looking to provide public open space on the site?
	No change from previous submission
	No
Are you	looking to provide community facilities on the site?
	No change from previous submission
	No
Are you	looking to provide recreation and leisure facilities on the site?
	No change from previous submission
	No
Are you	looking to include health facilities on the site?
	No change from previous submission
	No
Are you	I looking to provide a hotel on the site?
	No change from previous submission
	No
Are you	I looking to provide retail space on the site?
	No change from previous submission

Yes	
No	
Are you looking to provide any other accompanying uses on the site not mentioned in previous questions?	
No change from previous submission	
Yes	
No	
4	Þ

When is the site available for development?



Site constraints

Is the site affected by flood risk?	
	No change from previous submission
	Yes
	No
Does th	e site have access to key utilities?
	No change from previous submission
	Yes
	No

Please provide detail of the access to utilities the site has
The site should be considered in the context of its position relative to Cambridge City as well as Great Shelford
village centre.
Does the site contain is lie adjacent to key infrastructure (such as pipelines, pylons, or electricity sub-stations)?
No change from previous submission
Yes
No

Declaration

Open a read only view of the answers you have given (this will open in a new window)

Please note: If you are using Internet Explorer as your browser, you will not be able to view your answers via the link above as this is not supported in Internet Explorer.

Declaration

I declare that the information I have provided on this form is accurate