

## CONTENTS

INTRODUCTION	l
WIDER CONTEXT	2
MOVEMENT ANALYSIS	4
MOVEMENT OPPORTUNITIES	5
CONSTRAINTS & OPPORTUNITIES	6
WIDER GREEN INFRASTRUCTURE	8
LANDSCAPE CHARACTER	9
FEN DITTON LANDSCAPE	10
GREEN INFRASTRUCTURE FRAMEWORK	12
VISION OBJECTIVES	14
DESIGN PRINCIPLES	18
LANDSCAPEVISION	20
ILLUSTRATIVE PLAN	22
PHASING	24
THE COUNTRYSIDE APPROACH	27
CREATING A LEGACY	30
CREATING GREEN & SUSTAINABLE COMMUNITIES	34
OUR NEW COMMUNITIES CASE STUDIES	37







## INTRODUCTION

This Vision Document introduces proposals for The Dittons in support of the promotion of the site through the emerging Greater Cambridge Local Plan.

The site is well located to both existing and future sustainable transport connections and there is good potential for this site to become a sustainable extension to Cambridge, that enhances the natural landscape assets and connects to sustainable movement corridors coming forward, whilst respecting the setting of the necklace village of Fen Ditton.

believe this is an outstanding opportunity to deliver a sustainable community, defined by high quality, energy efficient housing and exceptional placemaking, underpinned by strong ethos of legacy.

Our proven track record of promoting and delivering new communities will be crucial in giving stakeholders confidence in the quality of development proposals and assurance that the site will deliver much needed local housing and alongside community facilities which will benefit both the new and existing communities of Fen Ditton.

has a strong reputation for design-led housebuilding with associated uses and we have developed some of the most sought-after neighbourhoods and communities in the country. Our placemaking experience combined with our long-term approach to place-keeping ensures our developments stand the test of time.

The Vision for The Dittons has been informed by a range of technical information which will be built upon through the site promotion process.

are keen to engage with the Councils, key stakeholders

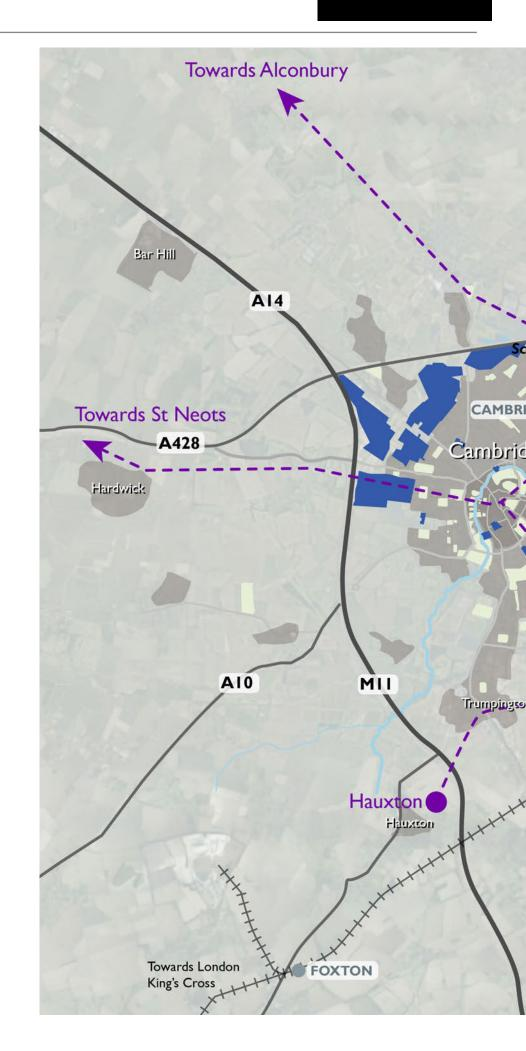
with the Councils, key stakeholders and the local community throughout the development of the proposals at the appropriate junctures.

## WIDER **CONTEXT**

## BEAUTIFULLY PLACED

The site at Fen Ditton is located south of AI4, on the north east of Cambridge. The nearest train station to the site is Cambridge North to the west.

The site is positioned between two major land allocations, and there is good potential for this site to become a sustainable extension to Cambridge, that enhances the natural landscape assets and connects to sustainable movement corridors coming forward, whilst respecting the setting of the necklace village of Fen Ditton.

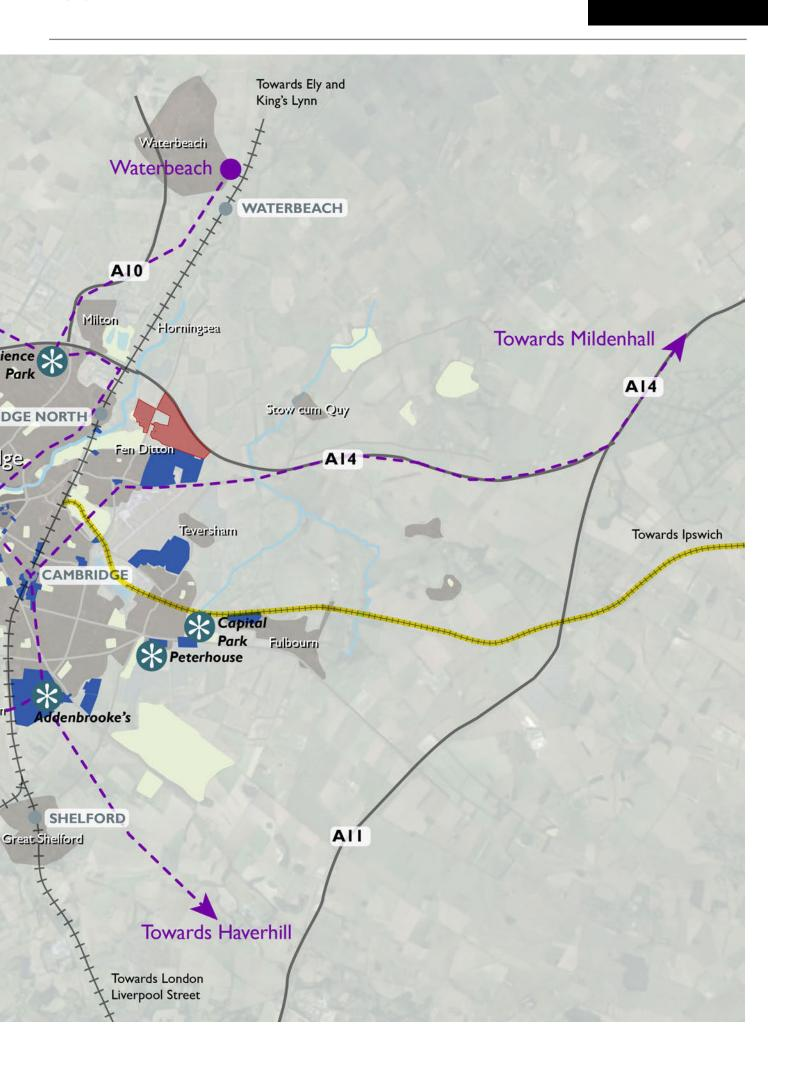


Potential Cambridgeshire Autonomous Metro (CAM) routes or equivalent/alternative scheme

Allocated sites

Major employment sites



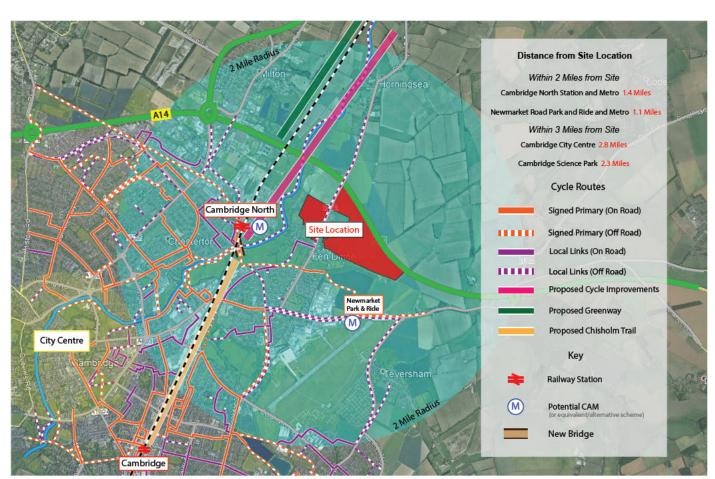


### **MOVEMENT ANALYSIS**

#### POTENTIAL CONNECTIONS TO CAM & CYCLE FACILITIES

This plan demonstrates that the site is in a highly accessible location by cycle, with a number of proposed sustainable transport improvements coming forward.

In particular, the site is 1.4 miles to Cambridge North Station and potential CAM Metro Station, and only 1.1 miles to the Newmarket Road Park and Ride and potential CAM Metro Station (or equivalent/alternative scheme). The site is less than 3 miles from Cambridge City Centre and the Science Park.



Potenital Connections to CAM and Cycle Facilities

### MOVEMENT OPPORTUNITIES

#### PROPOSED TRAVEL INITIATIVES

This plan shows the proposed initiatives we would implement at the development, which involves:

- Potential to divert an existing bus service into the site;
- Free/discounted bus travel for residents:
- Cycle initiatives such as cycle training for residents and e-bike incentives;
- Marketing information for residents and the surrounding area to promote travel by sustainable means;
- The introduction of the Fen Ditton Smarter Choices and Better Points schemes for residents of the development and the surrounding area to incentivise sustainable travel with a reward based scheme;
- IT assistance campaign to promote working from home or a work hub and reducing the need to travel.



Proposed Travel Initiatives

### **CONSTRAINTS & OPPORTUNITIES**

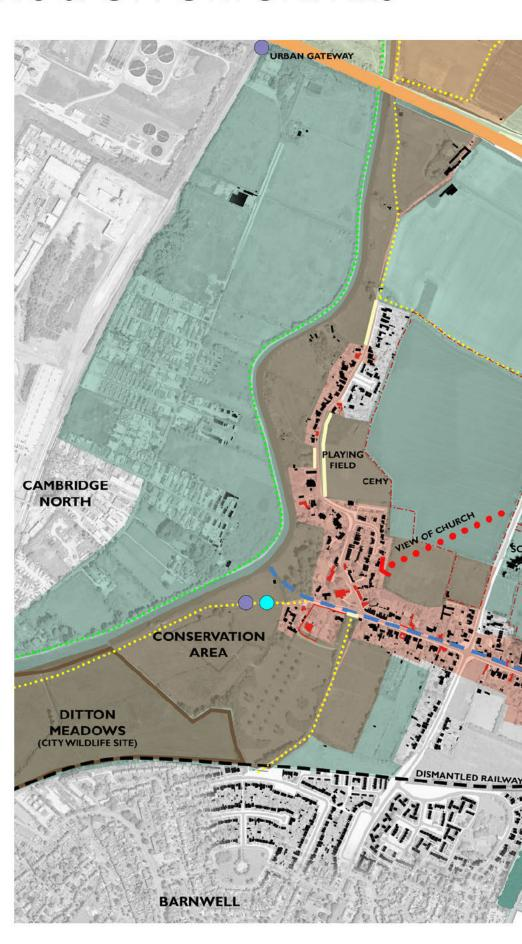
Land at Fen Ditton is characterised by the rich heritage architecture and landscapes within the Conservation Area, that runs along the High Street and River Cam.

The site is visually well contained from the wider landscape and Green Belt, with the A14 forming a visual detractor in the Green Belt.

There is an opportunity to improve the biodiversity of land currently within the Green Belt through connecting the fen edge to the riverine landscape with green corridors and a nature recovery network. There is also a good network of footpaths and cycle routes in the vicinity, with new 'super' cycleways proposed nearby.

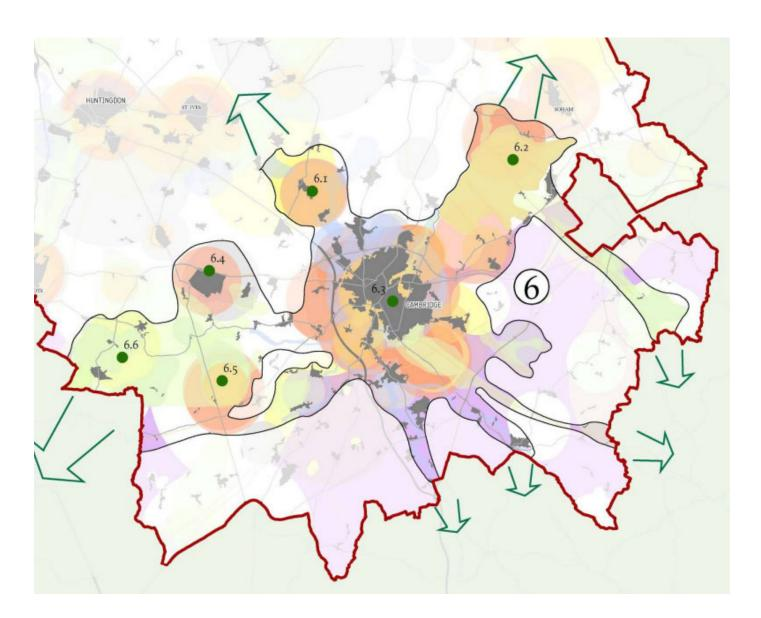
Development could take the form of a cluster of smaller settlements, collectively forming 'The Dittons', which would be set within and amongst its landscape, connected by a network of landscape and wild infrastructure, and not imposing on it.

The Dittons would respect the existing Conservation Area and views to key listed buildings such as the Church tower. Development parcels could be carefully sized and placed so they do not compete with the historic necklace villages of Fen Ditton and Little Ditton.





### WIDER GREEN INFRASTRUCTURE



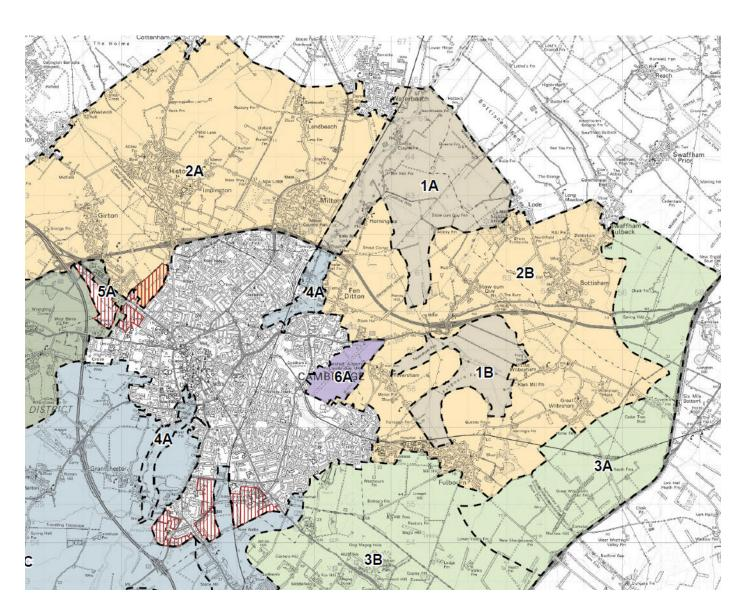
The Cambridgeshire Green Infrastructure Strategy (2011) sets out a multi-functional Strategic Network, which is separated into six distinctive Strategic Areas. The site is located within the north eastern part of Area 6, linking Cambridge to its surrounding countryside.

# OPPORTUNITIES FOR GREEN INFRASTRUCTURE THEMES:

- Biodiversity: enhancing, linking, protecting nature conservation designations
- Climate Change: flood storage, urban cooling through tree planting and green space creation
- Gateway: habitat creation, wider countryside connectivity
- Heritage: using network of historic linear features

- Landscape: improving and maintaining the key habitats
- Publicly Accessible Green
   Space: significant deficiencies at the 2ha plus standard
- Public Rights of Way: allow access to Green Infrastructure Sites and the wider countryside

## LANDSCAPE CHARACTER



### LANDSCAPE CHARACTER

The site is located within the Eastern Fen Edge Landscape Character Area. The site exhibits a number of Fen Edge characteristics, being relatively open arable land with occasional hawthorn hedgerows and a well vegetated disused railway. The A14 runs along the northern boundary and is an audible detractor.



### FEN DITTON LANDSCAPE



'The Dittons...A beautiful collection of villages set within a rich Fen Edge landscape'


# FEN DITTON, LITTLE DITTON & DITTON END

- A collection of villages set within a Fen Edge landscape.
- An eclectic mix of small settlements nestled within an established fen edge landscape
- Lush interconnected mosaic of woodland, hedgerow, meadow and water

### LINKING THE RIVER TO FEN & BACK AGAIN

- Nature uninterrupted: a route for wildlife from the River Cam to the wider countryside and fenland landscape, as part of a wider nature recovery network
- Connected network of routes for people and wildlife
- Ribbons of wild infrastructure weaving together a sequence of connected beautiful places
  - o Community Cook Out meadow
  - o Sculpture trail
  - o The Easy Green picnic
  - o Rapt stage and event space
  - o Sunflower fields
  - o Ditton Grove community orchard
- Safe legible green routes between villages for people and wildlife to explore

- Village hearts and framed views create space and room to pause and linger
- Creating space for a community to grow unhurried
- Inclusive spaces to encourage a diversity of community and events: 'Ditton Grow' festival; sculpture trail; places for community cook outs; wild swimming; open air cinema and stage; foraging routes for greenery for wreath making/ crumble creating; gallery space for artists;
- Ditton villages community growing initiative: A web of community growing space spread across the villages with a map and an app: leeks outside the community loos, carrots and courgettes bordering a café, sunflower maze behind the school; wild foraging routes for blackberries and sloes



## **GREEN INFRASTRUCTURE FRAMEWORK**

An understanding of the wider green infrastructure, landscape character, and site and context have informed the development of key design principles that have helped shape the wider landscape vision.

Reflect the transition from riverine to fen edge landscape, incorporating existing landscape characteristic features into the site wide green infrastructure framework.

Establish a green link from Milton Country Park, across and through the site, linking with High Ditch Road and the Marleigh development to the south and beyond to the regeneration at Cambridge Airport.

Development parcels should be carefully sized and placed so they do not compete with the historic necklace pattern of Fen Ditton and Little Ditton.

Respect the setting of the Fen Ditton Conservation Area and maintain the key views towards the Church.

Reinforce landscape along the AI4 to form a robust edge to Green Belt and adjacent fen edge landscape.

Retain the existing public footpath on site and create safe pedestrian connections to the wider countryside.

River Cam

'Green' Link

Eco-corridor

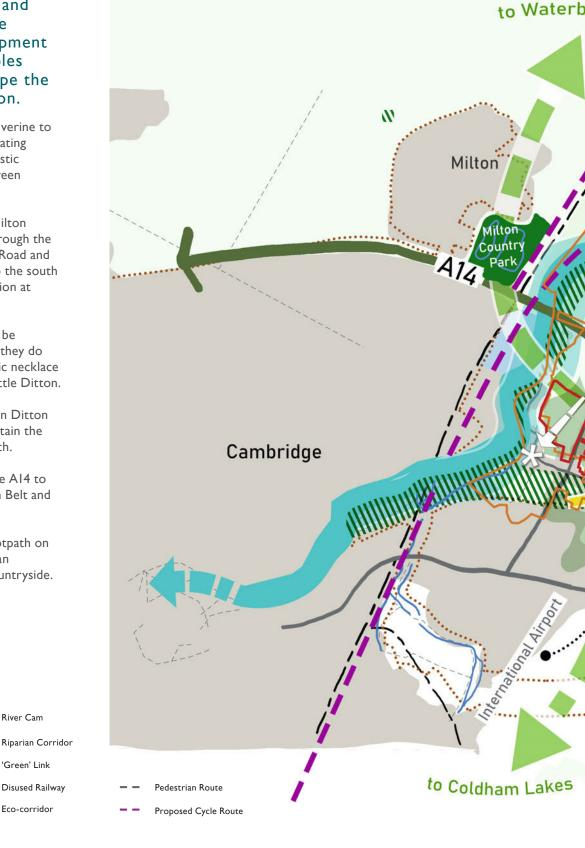
Site Boundary

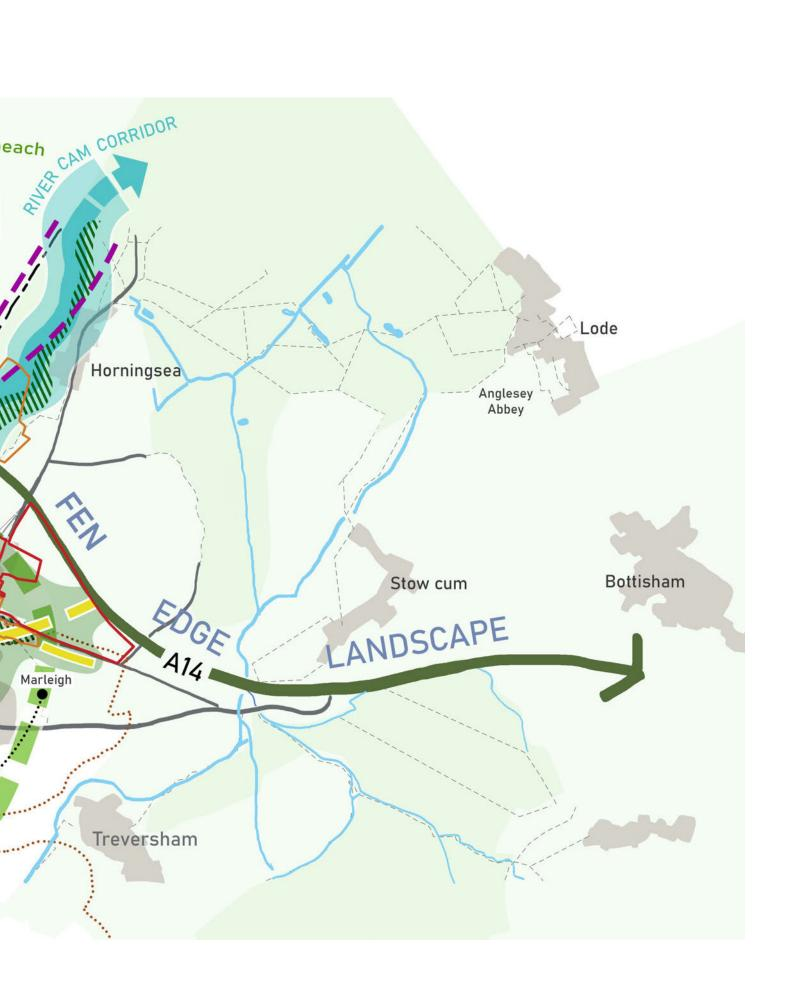
Conservation Area

Greenbelt Extent

Settlement

Green Buffer





## VISION OBJECTIVES


### UNINHIBITED FAIR SHARE COMMUNITY

Imagine a place where everyone has equal access to the public realm and feels they belong.

When designing a place where everyone feels welcome, lessons can be learnt from the design of feminist cities and spaces. This includes safety at all times of day with 'eyes on the street', as Jane Jacobs taught us 60 years ago. However, we now have a new responsibility in ensuring places are inclusive and uninhibited for all.

From the large-scale country parks and village greens with activity zones to invite all ages, to public bathrooms that cater for the elderly, or pregnant and breastfeeding women, we must design spaces where everyone can feel comfortable, secure and free.

Through the pandemic, the value and necessity of public and natural spaces that cater for everyone has been brought into sharp focus. Fair shared communities are places with short travel distances, sustainable transport options, and equity in access for all genders, minorities and marginalised groups.



### UNINHIBITED EVERYONE INVOLVED



Vision Workshop, Chelmsford Garden Village

At partnership. We recognise the importance of using a collaborative approach to building good relationships with councils, statutory authorities and agencies at all stages of planning and development.

We work closely with existing communities to understand their concerns and aspirations to help shape our developments.

Putting people at the heart of the creative process, unearthing the real needs of a community, empowering stakeholders, creative good will, inspiring community spirit and building consensus.

Far from imposing ready-made off the shelf solutions, we build a vision together, which leads to creating places that are vibrant, valued and sustainable from the outset.

### UNHURRIED TAKING OUT THE JUGGLE

have a wealth of experience developing mixed-use new communities, creating vibrant neighbourhood centres which nurture community spirit with facilities designed in collaboration with local people.

The new community at Fen Ditton will cater to a wide range of families and individuals by facilitating flexible lifestyles and choices. Including opportunities to work from home or shared co-working spaces, creating vibrant spaces and a work-life balance. Co-locating schools and care services with community spaces, flexible working and mixed-uses, will create better connected communities that shorten the commute and take the juggle out of people's daily lives.

The land at Fen Ditton provides the opportunity to create a happy and healthy community with infrastructure supporting community activity, health, education and quality of life.



Beaulieu Neighborhood Centre

### UNHURRIED NATURE AT YOUR DOORSTEP



Great oaks retained at Broadbridge Heath

Imagine a place where you can live your life outdoors through the seasons, and everyone's life is enriched by nature.

We specialise in designing sensitive and innovative masterplans which maximise the potential of the natural landscape. Finding ways to protect and enhance the best aspects so that they can enrich the proposals and deliver a strong character with an instant sense of maturity.

We believe in landscape led masterplanning with the aim of creating a living landscape. Built in the right way, in the right place, new housing can make a positive contribution to nature and the people who live there. We believe everyone has a right to natural space, and that this can provide 'equigenesis' — an equalising environment that uplifts everyone's health and wellbeing.

A vision to create spaces which allow wildlife, nature and people to thrive together.

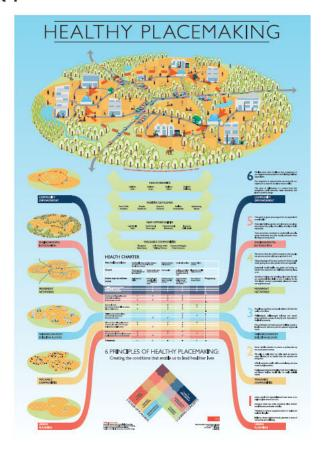
## VISION OBJECTIVES

### UNHURRIED SLOW MOVEMENT

Imagine a place where you exercise daily without even noticing, and your daily commute reduces stress, improving your health and mental wellbeing.

The land at Fen Ditton offers the opportunity to deliver a community where everything you need is within walking and cycling distance.

The combination of a compact mixed-use urban structure, meeting daily needs within walking distance, and providing integrated green space creates the conditions for people to lead healthy lives by encouraging 'active travel', reducing vehicular traffic, improving the public realm and enhancing social interaction.



### **UNFOLDING JOURNEYS & EXPERIENCE**

Imagine a place where you stay out too late watching the stars, and you feel safe walking home at night.

Fen Ditton is characterised by moments of surprise and delight in the detail. It is a rich tapestry of landscape and urban form that slowly reveals places and spaces along the way. From hidden courtyards to the open expanses of the river and the fenland, development brings the opportunity to connect these spaces with a ribbon of beautiful landscapes and high quality architecture.

The journey through the renewed landscapes and clusters of neighbourhoods will offer areas of vibrancy and tranquility, with rooms within nature that allow people to relax and linger.

Through a staged placemaking approach, we propose including distinctive character areas set within a landscape setting ensuring a strong identity and sense of community is created from day one.



Fen Ditton Meadows

### **UNFOLDING COMFORT & BEAUTY**

Imagine a place where you can view nature from your living room, and its feels like a painting you can inhabit.

We specialise in contextual placemaking, the site and its surroundings along with local knowledge from the community and stakeholders will inform the unique vision for the Dittons.

We propose carefully placing smaller parcels of development within an enhanced ecological network, that restores the historic fenland and connects to existing natural assets, such as the woodland along the dismantled railway, Ditton Meadows and the River Cam.

Through analysis of the historic growth of Fen Ditton and the unique and varied architectural character and 'moments' within the urban fabric, we would develop an architectural approach that will enhance local distinctiveness and beauty.

Homes would be designed to improve transparency between in and outdoors, and make every dwelling feel connected to the unique landscape that envelopes it.



Wickhurst Green



### **DESIGN PRINCIPLES**

The landscape vision for The Dittons draws on the contextual analysis to shape a series of landscape placemaking principles:



### I. COMMUNITY HEART

 Connecting the two sites and linking to the primary school with a public space and pedestrian / cycling routes

### 2. WIDEN ACCESS INTO EAST SITE

 Moving the school's playing field to the east to provide wider access and arrival space into the eastern site, and room for school expansion





## 5. LANDSCAPED INTERFACE WITH THE A 14

- Filtering views
- Productive / natural interface
- Opportunity for larger bodies of water and attenuation ponds to be introduced, renewing and strengthening the fenland landscape character

## 6. MEANDERING NECKLACE OR TENDRILS OF DEVELOPMENT

- Inspired by historic growth of Fen Ditton and smaller development parcels
- Respecting the historic grain of Fen Ditton
- Interaction between built form and green space



### 3. GREENING NEW & OLD

- Positive interface between the Conservation Area and new development
- Places where new touches old and where it steps away
- Pockets of green and expansion of recreation ground to connect new and old



## 7.THREE DISTINCT CHARACTER AREAS

- Reflecting varying typologies across Fen Ditton
- Creating unique landscape spaces and uses
- Providing green spaces from every doorstep



## 4. GREEN CORRIDOR FROM RIVER TO RAILWAY

- Connecting landscape from east-west
- Links to wider movement and leisure network

### LANDSCAPE VISION

### CREATING SPACE FOR A COMMUNITY TO GROW

- Inclusive spaces to encourage a diversity of community and events: 'Ditton Grow' festival; sculpture trails; places for camping and community cook outs; wild swimming; open air cinema and stage; foraging routes for wreath making/ crumble creating; gallery space for artists;
- Ditton villages community growing initiative: A web of community growing space spread across the villages: leeks outside the community loos, carrots and courgettes bordering a café, sunflower maze behind the school; wild foraging routes for blackberries and sloes

### VILLAGES SET WITHIN A LANDSCAPE

 An eclectic mix of small settlements nestled amongst and within an established fen edge landscape connected by a network of landscape and wild infrastructure.



'THE DITTONS...A
BEAUTIFUL COLLECTION
OF VILLAGES SET
WITHIN A RICH FEN
EDGE LANDSCAPE'



## ILLUSTRATIVE PLAN

### THE DITTONS

Beautifully placed, beautiful spirit, beautiful buildings.

To enhance the existing spirit of Fen Ditton, we propose creating a series of necklace settlements, clustered in small parcels that are set within distinctive and renewed landscape.

Each cluster will draw inspiration from character generators in the historic village and landscape, creating places that are distinctively local and beautiful.

The landscape-led design will restore the historic fenland and connect existing pockets of woodland together, creating a natural network that is bigger, better and more joined up.

Ensuring that every home has direct access to attractive, natural green space, will improve wellbeing for all and encourage active travel.

The mixed-use centre in the heart of the community will allow for flexible lifestyles and opportunities, through co-locating services and community infrastructure with education, care and co-working spaces.

- Community heart with a mixed-use centre, where community is created. nurtured and expanded
- A green corridor linking up the River Cam to the strategic leisure greenway and the Nature Reserve
- 3 Enhanced wildlife corridor and landscape gap
- 4 Proposed Nature Reserve
- Filtered views from the A14, and the gateway into the development through greening of railway and the introduction of Nature Reserve
- Green and blue nature strip that adds valuable habitat for wildlife to flourish, as well as softens views, noise and air pollution from the A14





### **PHASING**



### STAGED PLACEMAKING

We propose starting development in the western site, to create a new arrival space that is connected to the existing school and community. Early planting and landscape mitigation would be included in this initial phase, to allow time for trees to grow and mature, creating an attractive setting for later phases.

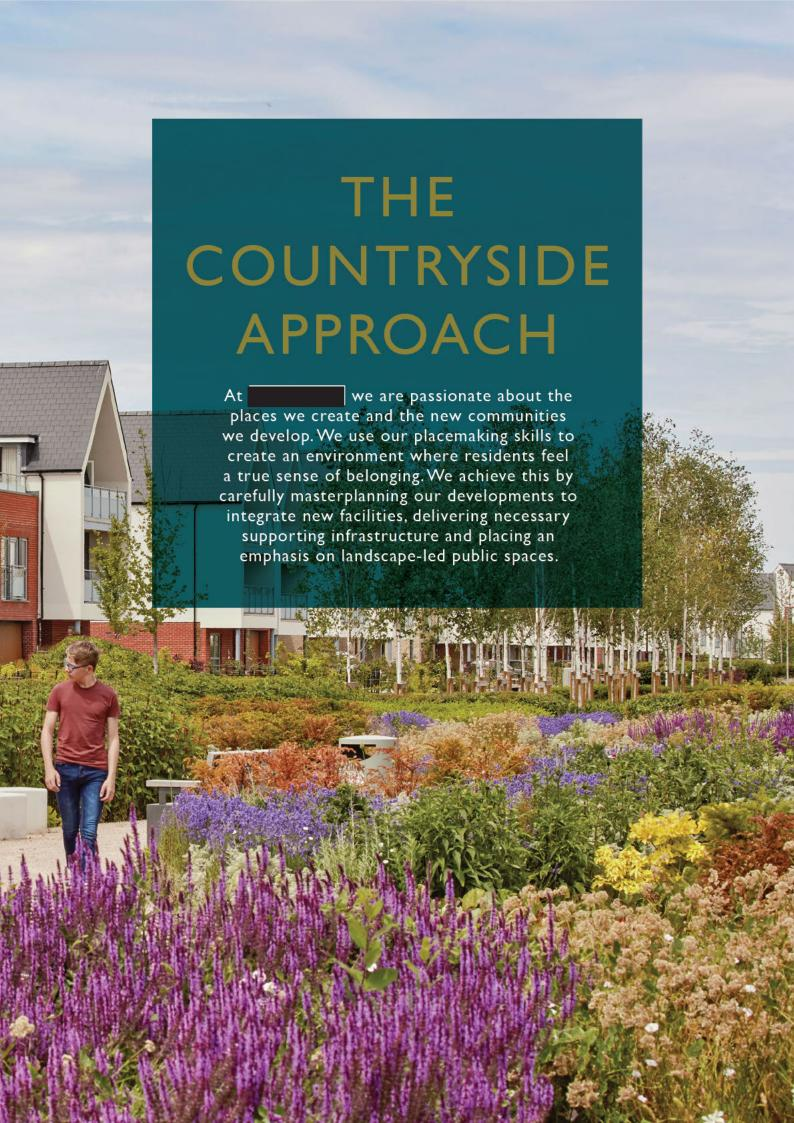
We also propose adopting meanwhile uses, productive landscapes and festivals to 'level' up the offer to encourage diversity of community. This has been inspired by the most successful types of diverse community in the countryside, recognising:

Festivals are transformational. They appear from nowhere and create an instant community and bring all kinds of people together across the country. Edinburgh and Hay-on-Wye festivals take place spread across towns/ cities and big field festivals like Glastonbury, Bestival, Standon Calling are all so successful because they're accessible to all, they positively encourage diversity and every time you turn the corner you find something new.



THIS PAGE HAS BEEN LEFT BLANK FOR PAGINATION PURPOSES







#### **PLACES**

is not just about bricks and mortar

– our placemaking skills make a big difference to
people's lives in the communities we create.

#### **PEOPLE**

People are at the heart of our business - we invest in our team at all levels, embracing diversity and inclusion. We are focused on creating a sense of belonging; and our suppliers and partners are treated as part of our team.

#### LOVE

We are passionate about everything we do today and are proud about the legacy we leave behind. We care deeply about creating Places People Love.



### OUTSTANDING TRACK RECORD OF DELIVERY

has a proven track record of delivering valuable infrastructure and high-quality homes alongside community uses and public realm. This enables us to showcase successful developments we have been involved with to communities and stakeholders to help unlock planning consents.







#### VALUE-ADDED APPROACH

will ultimately implement the planning permission and Section 106 obligations, so we have an interest in ensuring the planning permission is valuable, economically viable and deliverable.

will deliver the landscaping and strategic infrastructure to establish an excellent gateway and maximise the value of the development.





### LONG TERM RELATIONSHIPS

Our reputation is founded on being a responsible developer, working closely with local authorities, communities and landowners.

- We work in partnership for the life of the project in order to secure successful outcomes for our partners
- We aim to leave behind a positive legacy and a place we can be proud of
- We use a collaborative approach to build good relationships with councils, statutory authorities and agencies at all stages
- · We work closely with existing communities



### **CREATING A LEGACY**

At , we believe that creating places the community loves is key to establishing a lasting legacy for the scheme.

Our highly successful approach to place-keeping and the long-term stewardship of our developments means that we create places which are highly valued by both residents as well as the wider community.

Currently we work with charitable bodies such as the Land Trust to take on the ownership and management of the open spaces and other community assets for the benefit of the community.

For instance, at our development at Beaulieu, Chelmsford the long-term stewardship of the scheme is in safe hands. Here, we appointed the Land Trust to manage and maintain Beaulieu's abundant variety of green spaces in partnership with the Beaulieu residents and wider local community.

The resulting meadows, parks, and gardens are therefore carefully managed to create and maintain a safe, clean and attractive environment with a focus on education and well-being for the whole community to benefit from.

We look forward to working in collaboration with the landowner to deliver a legacy model bespoke to Fen Ditton. We will draw on our wealth of experience and ensure a lasting legacy where open space, infrastructure, community and social assets are maintained and protected in perpetuity to create a thriving and successful community.





#### **OUR ETHOS**

Our business is built upon implementing a strong vision to provide the foundations for a successful, long-lasting community.

From the homes we build, to the resident associations we form, new communities are given the opportunity to thrive with a strong community spirit.



### **PLACES PEOPLE LOVE**

Placemaking is much more than just geography – it is a practice and philosophy, as much about the feelings people experience as the physical buildings.



# COST CONTROL WITHIN OUR VALUEADDED APPROACH

thoughtful approach is to deliver a high-quality scheme within a controlled cost budget.

A well-designed place is achieved by making the right choices at all levels including a well thought through masterplan, extensive landscaping and public spaces, facilitating connectivity and movement, and the creation of a strong identity.

The look and feel of the development is tied together through the use of character areas that include subtle differences in architectural design and detailing. Whilst the changes are subtle, they can make a significant difference within a "standard" cost budget.

Interesting and innovative integration of SUDS, careful colour palette choices and the use of a range of local vernacular are all examples of how ensure the developments are distinct.

This approach creates a wide range of high-quality homes, increases sales rates, and ensures quality is maintained throughout the scheme. achieves this value-added approach whilst carefully managing costs to maximise the landowner's returns.

Our delivery expertise in providing major infrastructure on large sites mean we can manage costs by:

- Accurately costing any abnormal and physical infrastructure requirements
- Negotiation Section 106 works and contributions to an appropriate level
- Ensure Section 106 contributions contribute positively towards placemaking.





## CORPORATE SOCIAL RESPONSIBILITY

We carry out our work in an ethical, safe, environmentally responsible and sustainable manner. The desire to have a positive impact on the people and communities who live in and around our developments is at the heart of our methodology. Our Sustainability Strategy focuses on the five areas that are most material to our business and include:

- Governance
- Ethical and Responsible Business
- · Customers and Community
- Environment
- Supply Chain



#### **MAXIMISING SOCIAL VALUE**

Our Social Value Policy ensures that we maximise the social value and beneficial impact that we bring to communities. Three key areas of importance to us are:

- To leave a positive legacy through our work with communities to ensure we deliver benefits for them and create more resilient and sustainable places.
- To monitor and measure the social value delivered through our activities, and continuously try to increase the value that we create.
- To support and embed sustainable development goals in accordance with the United Nation's Global Goals for Sustainable Development.



# CREATING GREEN & SUSTAINABLE COMMUNITIES

Sustainability is at the heart of what do. We ensure sustainability is embedded into our developments.

We ensure that our developments will become sustainable communities which mitigate and adapt to future effects of climate change. A wide range of sustainability measures can be employed, including:

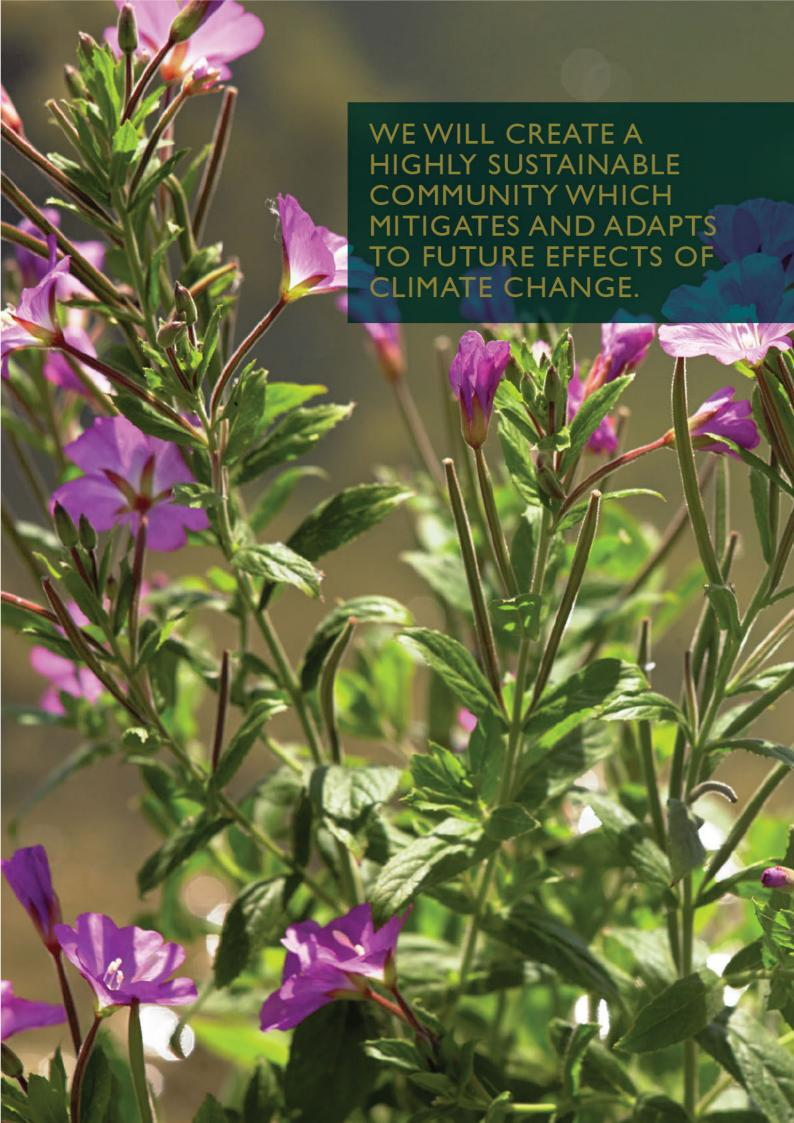
- Reducing the embodied carbon of construction through careful selection of building materials.
   Materials with a lower lifetime carbon impact will enhance the fabric energy efficiency performance. This can adapt to any changes to the Government's Future Homes Standard.
- Improving the operational efficiency of the scheme by incorporating low carbon renewable energy technologies. This can include the use of Smart Grid technologies, sustainable travel options and use of electric vehicle charging points, green roofs, and water harvesting.
- Extensive use of green and blue infrastructure. This improves carbon sequestration, minimises heat island effects, increases biodiversity and is more resilient to climate change and flood risk.

Modern methods of construction are playing a growing role in the delivery of new homes over the coming years and this is an area that has committed significant resource to.

has two off-site construction facilities and an additional factory planned at Bardon, Leicestershire which can deliver prefabricated building elements to development sites. Through these outlets new homes are being built that reduce construction waste and increase the speed of delivery.

work closely with landowners and other stakeholders to ensure that the latest in modern technologies and building methodologies are employed where appropriate.









## WHITTINGTON WAY

## BISHOP'S STORTFORD, EAST HERTS

promoted the land for release from the Green Belt and achieved planning permission for a sustainable new community incorporating a mix of uses.

We have used our creative placemaking skills to create an environment which will benefit new and existing residents.

We achieved this by carefully masterplanning to integrate new facilities, delivering necessary supporting infrastructure and placing an emphasis on landscape-led design.

Proposals have sought to maintain open views from the high ground, positioning buildings to provide unobstructed long-distance views along the Stort Valley to the south-east.

The site will deliver a range of mixedtenure housing along with commercial space and community facilities.









### **BEAULIEU**

### CHELMSFORD, ESSEX

Conceived as a sustainable urban extension for Chelmsford, Beaulieu comprises a series of individually designed neighbourhoods. The residential areas are supported by first class amenities including new schools, shops and healthcare facilities, all linked together by an extensive network of parkland and open spaces.

A multi-million pound package of new infrastructure is being provided to facilitate the development. This includes a major relief road, junction enhancements to the A12 and a new railway station, which has been enabled by a successful HIF funding application of £218m.













3,600 new homes



Beaulieu Park School - Essex's first all through school



176 acres of parks and open spaces



An additional primary school



Beaulieu Square
- Neighbourhood
Centre with
local facilities



New railway station



New relief



620,000 ft<sup>2</sup> commercial space including a hotel and 430,000 ft<sup>2</sup> business park



Delivery 2014 to 2027

## GREAT KNEIGHTON

## TRUMPINGTON, CAMBRIDGE

Great Kneighton is a sustainable new community comprising high quality integrated neighbourhoods built on former Green Belt land.

It features award-winning contemporary architecture designed to appeal to the local market and enable the delivery of higher density housing sought by the local authority.

Significant early investment was made in the delivery of infrastructure including a 120 acre country park, primary and secondary schools and a new town square. Adjacent to Great Kneighton we are creating the 3 million sq ft Cambridge Biomedical Campus, in partnership with Liberty Property Trust and Cambridge University Hospitals NHS Foundation Trust.



269 acres on former Green Belt



New town square with shops and community building - library, café and health centre



2,550 new homes



120 acre country park with allotments, sports pitches, adventure play, skate and BMX parks



New primary and secondary schools



Community gardens



Delivery









## BOURN AIRFIELD

has successfully promoted the Bourn Airfield site through the South Cambridgeshire Local Plan process to secure an allocation for the new village of 3,500 homes.

We have worked closely with South Cambridge planning department to develop a landscape-led masterplan which the Planning Committee resolved to grant outline planning permission for in February 2021.

The new village has been designed to reflect the site's airfield heritage. It will comprise 3,500 new homes of which 40% will be affordable. The creation of this new community incorporates the provision of two primary schools and a secondary school, a village centre providing a variety of retail opportunities, community buildings, retirement and care homes, sports and recreation spaces. The worked with the Cambridgeshire Wildlife Trust to design a scheme which will deliver a Biodiversity Net Gain of over 11% compared to its current agricultural use.

Bourn Airfield has been designed to promote the use of sustainable modes of transport both within the site and to access local employment and services. This includes incorporating the proposed Cambridge to Cambourne strategic public transport route within the site.

