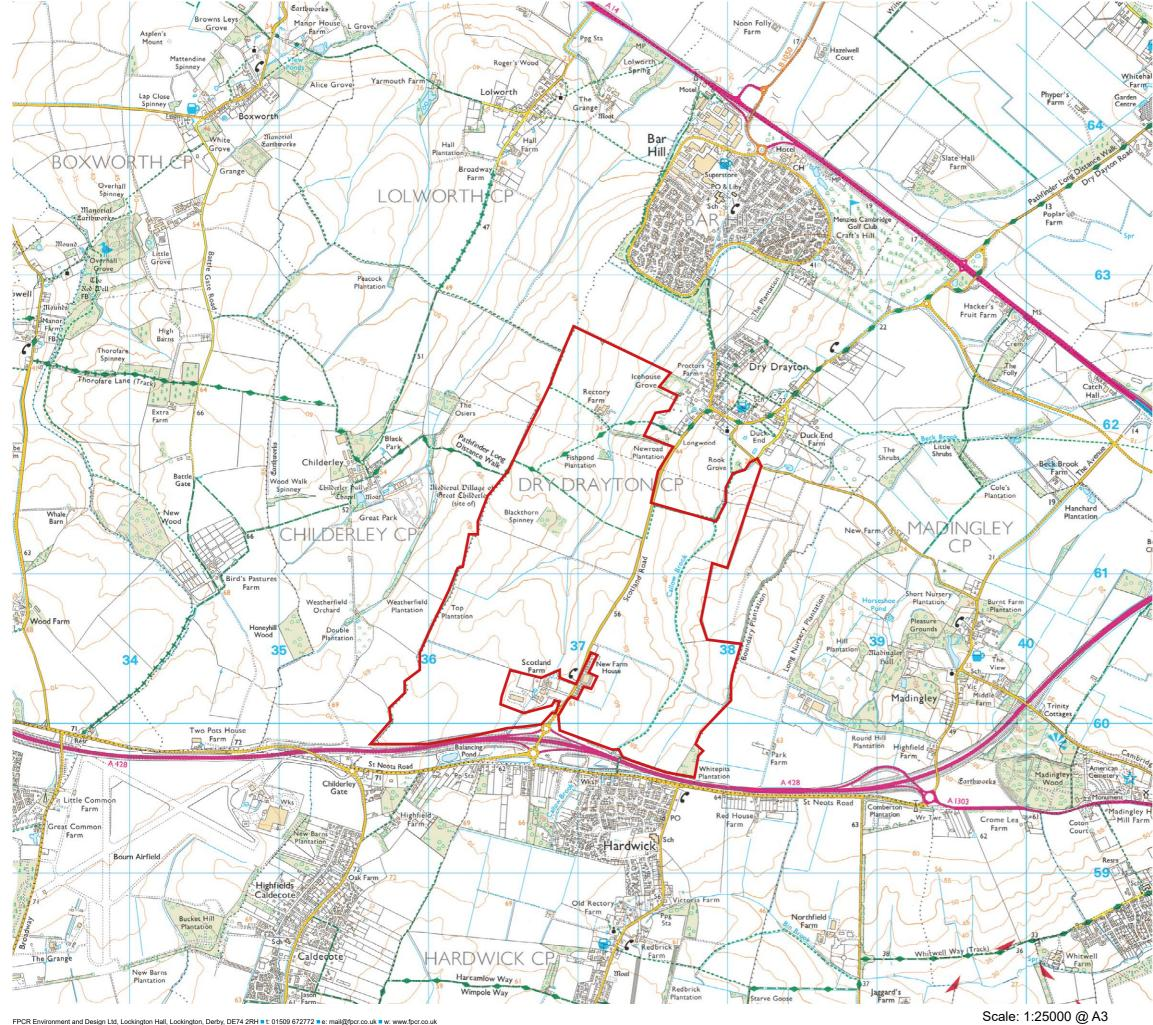




LANDSCAPE AND VISUAL APPRAISAL

Prepared on behalf of: Dry Drayton Estate Ltd & Hallam Land Management

By: FPCR Environment & Design Ltd



masterplanning = environmental assessment = landscape design = urban design = ecology = architecture = arboriculture

0

This drawing is the property of FPCR Environment and Design Ltd and is issued on the condition it is not reproduced, retained or disclosed to any unauthorised person, either wholly or in part without written consent of FPCR Environment and Design Ltd.

Ordnance Survey material - Crown Copyright. All rights reserved. Licence Number: 100019980 (Centremapslive.com)



Site Boundary



Dry Drayton Estate Ltd & Hallam Land Management Ltd

project Scotland Farm, Cambridge

fpcr drawing title LOCATION PLAN



^{issue date} 25 May 2021 rev



FPCR Environment and Design Ltd, Lockington Hall, Lockington, Derby, DE74 2RH = 1: 01509 672772 = e: mail@fpcr.co.uk = w: www.fpcr.co.uk masterplanning = environmental assessment = landscape design = urban design = ecology = architecture = arboriculture

Scale: 1:25000 @ A3

This drawing is the property of FPCR Environment and Design Ltd and is issued on the condition it is not reproduced, retained or disclosed to any unauthorised person, either wholly or in part without written consent of FPCR Environment and Design Ltd.

Aerial imagery @ 2019 Bluesky, DigitalGlobe, Getmapping plc, Infoterra Ltd and Bluesky. Map data @ 2019 Google



Site Boundary



Dry Drayton Estate Ltd & Hallam Land Management Ltd

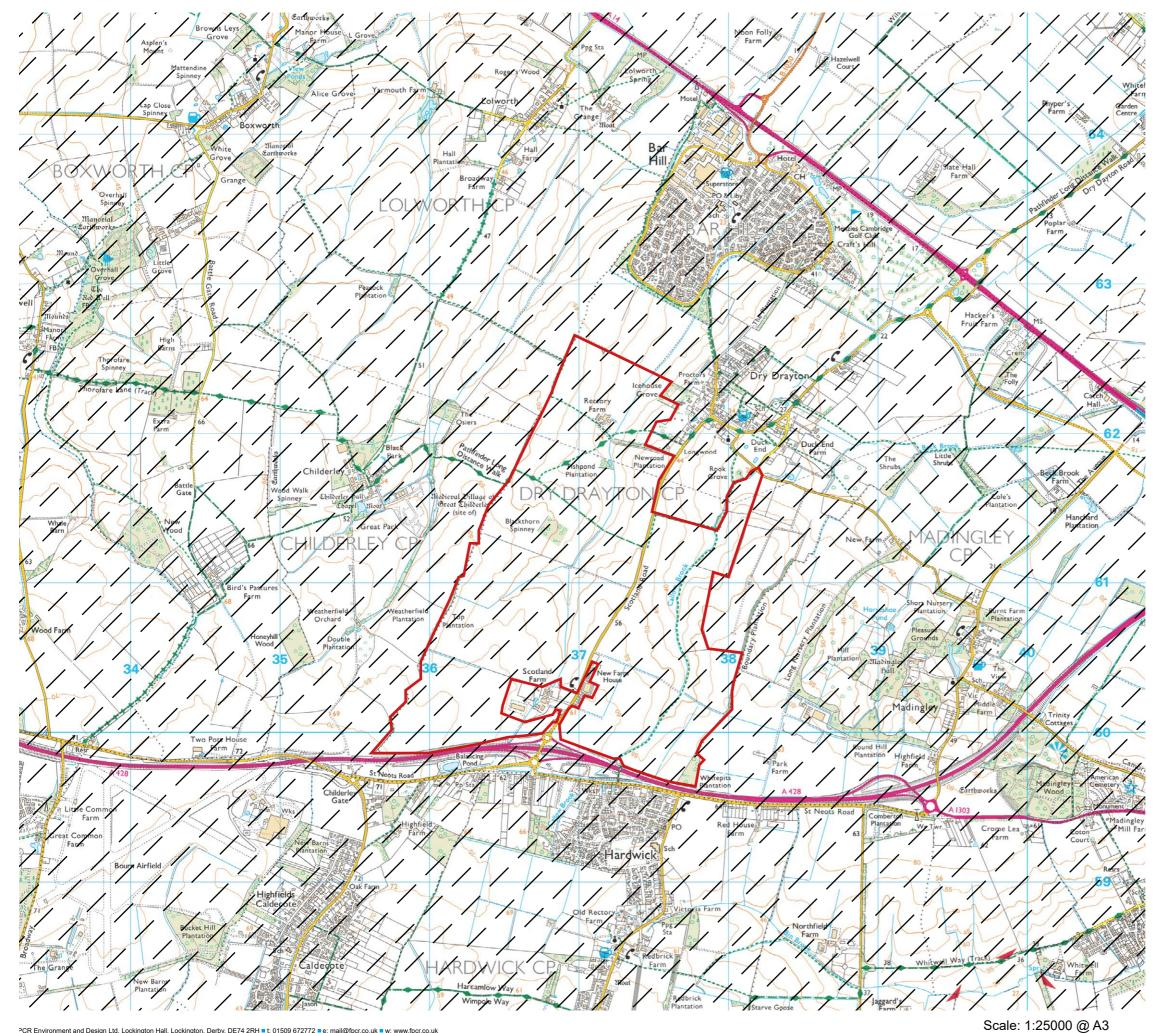
^{project} Scotland Farm, Cambridge



drawing tile AERIAL PHOTOGRAPH



^{issue date} 25 May 2021



²CR Environment and Design Ltd, Lockington Hall, Lockington, Derby, DE74 2RH = t: 01509 672772 = e: mall@fpcr.co.uk = w: www.fpcr.co.uk iasterplanning = environmental assessment = landscape design = urban design = ecology = architecture = arboriculture

0

This drawing is the property of FPCR Environment and Design Ltd and is issued on the condition it is not reproduced, retained or disclosed to any unauthorised person, either wholly or in part without written consent of FPCR Environment and Design Ltd.

Ordnance Survey material - Crown Copyright. All rights reserved. Licence Number: 100019980 (Centremapslive.com)



Site Boundary

*the site falls entirely within NCA 88 Bedfordshire & Cambridgeshire Claylands

Cambridgeshire Landscape Guidelines (1991) Landscape Character Areas



Area 3 Western Claylands



Dry Drayton Estate Ltd & Hallam Land Management Ltd

^{drawn} LAN/CEH

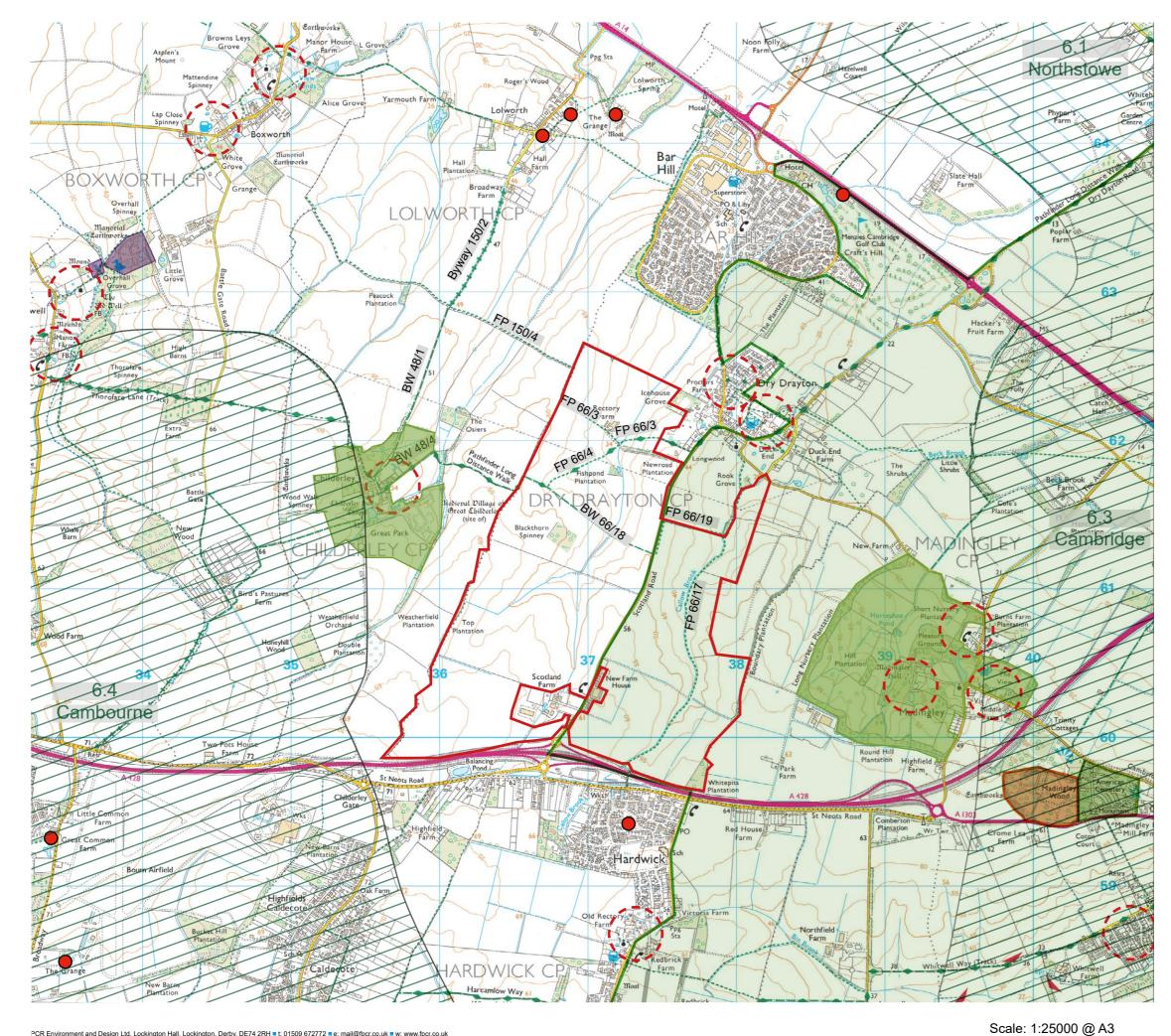
^{project} Scotland Farm, Cambridge

fpcr drawing title LANDSCAPE CHARACTER

^{scale} 1:25,000 @ A3



^{issue date} 25 May 2021 rev



PCR Environment and Design Ltd. Lockington Hall. Lockington. Derby. DE74 2RH = t: 01509 672772 = e: mail@fpcr.co.uk = w: www.fpcr.co.uk asterplanning = environmental assessment = landscape design = urban design = ecology = architecture = arboriculture

0	500	1000m

This drawing is the property of FPCR Environment and Design Ltd and is issued on the condition it is not reproduced, retained or disclosed to any unauthorised person, either wholly or in part without written consent of FPCR Environment and Design Ltd.

Ordnance Survey material - Crown Copyright. All rights reserved. Licence Number: 100019980 (Centremapslive.com)



Site Boundary



Cambridgeshire Green Belt



Cambridgeshire Strategic Green Infrastructure Network (with Target Project Reference)



Registered Parks and Gardens



Site of Special Scientific Interest



Scheduled Monuments



Individual Listed Buildings



Cluster of Listed Buildings



Footpaths and Bridleways

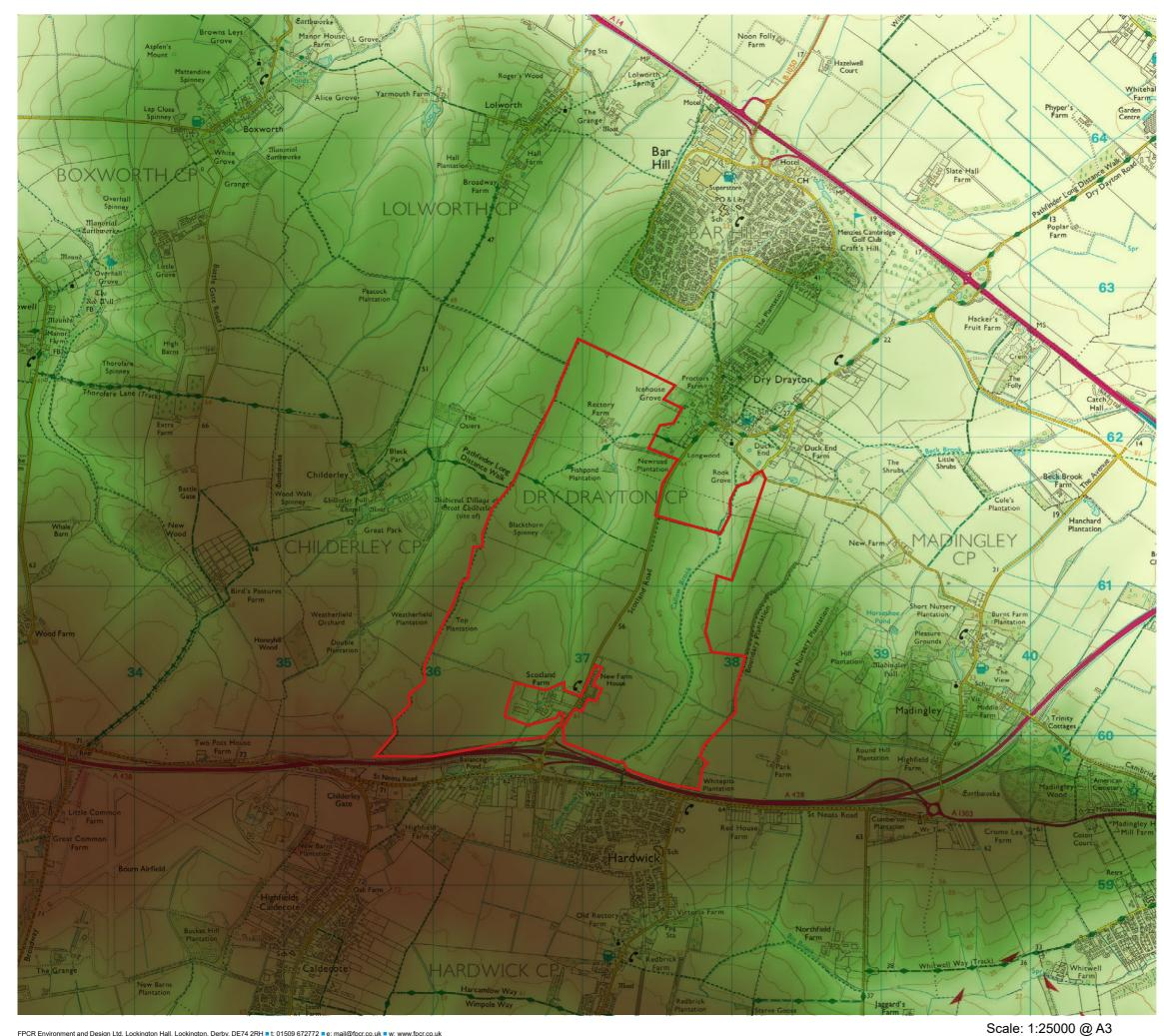


Dry Drayton Estate Ltd & Hallam Land Management Ltd project Scotland Farm, Cambridge

fpcr drawing title DESIGNATIONS



^{issue date} 25 May 2021



FPCR Environment and Design Ltd. Lockington Hall. Lockington, Derby, DE74 2RH = t: 01509 672772 = e: mail@fpcr.co.uk = w: www.fpcr.co.uk masterplanning = environmental assessment = landscape design = urban design = ecology = architecture = arboriculture

0

This drawing is the property of FPCR Environment and Design Ltd and is issued on the condition it is not reproduced, retained or disclosed to any unauthorised person, either wholly or in part without written consent of FPCR Environment and Design Ltd.

Ordnance Survey material - Crown Copyright. All rights reserved. Licence Number: 100019980 (Centremapslive.com)

Site Boundary

70m-75m AOD

65m-70m AOD

60m-65m AOD

55m-60m AOD

50m-55m AOD

45m-50m AOD

40m-45m AOD

35m-40m AOD

30m-35m AOD

25m-30mmAOD

20m-25m AOD

15m-20mmAOD

<=15m AOD

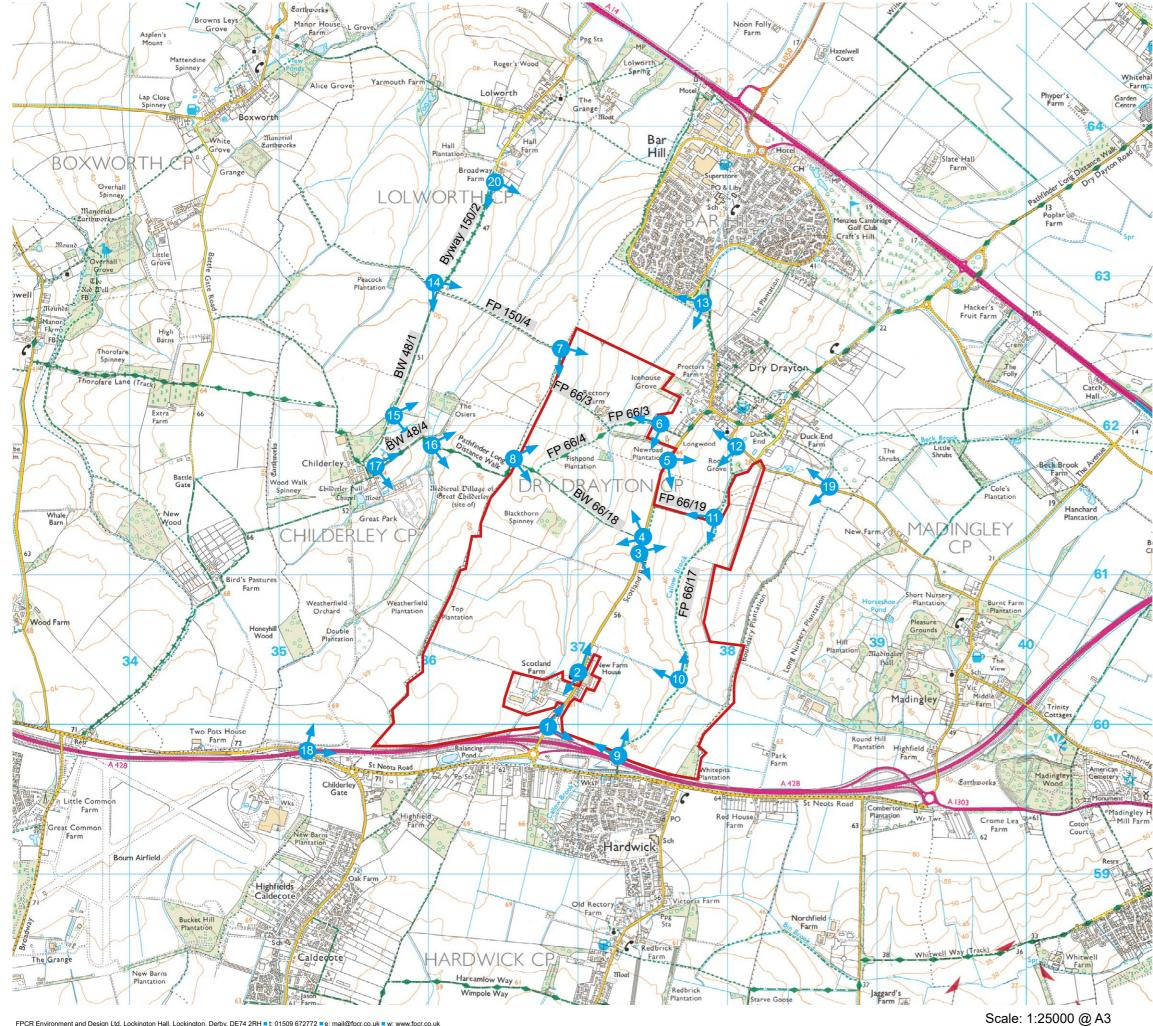


Dry Drayton Estate Ltd & Hallam Land Management Ltd ^{project} Scotland Farm, Cambridge

fpcr drawing title TOPOGRAPHY



^{issue date} 25 May 2021



FPCR Environment and Design Ltd. Lockington Hall. Lockington, Derby, DE74 2RH = t: 01509 672772 = e: mail@focr.co.uk = w: www.focr.co.uk masterplanning = environmental assessment = landscape design = urban design = ecology = architecture = arboriculture

0

This drawing is the property of FPCR Environment and Design Ltd and is issued on the condition it is not reproduced, retained or disclosed to any unauthorised person, either wholly or in part without written consent of FPCR Environment and Design Ltd.

Ordnance Survey material - Crown Copyright. All rights reserved. Licence Number: 100019980 (Centremapslive.com)



Site Boundary



Photo Viewpoint Location

Public Right of Way Referance



Dry Drayton Estate Ltd & Hallam Land Management Ltd

^{project} Scotland Farm, Cambridge

fpcr viewpoint location plan



^{issue date} 25 May 2021 rev






Photo Viewpoint 1 Date & time of photo: 29 March 2021,13:15 Camera make & model, & sensor format: Canon EOS 60, FFS Horizontal Field of View: 87° Direction of View: 315°, bearing from North Camera location: 36867 60066, 61m AOD

Printing note: To give the correct viewing distance the sheet should be printed at a scale of 1:1 on A1. To be viewed at comfortable arms length.

Visualisation Type: Type 1 Projection: Cylindrical Enlargement factor: 100%

This drawing is the property of FPCR Environment and Design Ltd and is issued on the condition it is not reproduced, retained or disclosed to any unauthorised person, either wholly or in part without written consent of FPCR Environment and Design Ltd. Ordnance Survey material - Crown Copyright. All rights reserved. Licence Number: 100019980 (Centremapslive. com)



Dry Drayton Estate Ltd & Hallam Land Management Ltd Scotland Farm, Cambridge dawing tile PHOTO VIEWPOINT 1 dawin liaze dale LAN / GH 28 May 2021 Figure 7



Photo Viewpoint 2(i): View west from Scotland Road



Photo Viewpoint 2(ii): View west from Scotland Road



Photo Viewpoint 2 Date & time of photo: 29 March 2021,13:20 Camera make & model, & sensor format: Canon EOS 60, FFS Horizontal Field of View: 169° Direction of View: 335°, bearing from North Camera location: 37029 60336, 60m AOD

Printing note: To give the correct viewing distance the sheet should be printed at a scale of 1:1 on A1. To be viewed at comfortable arms length.

Visualisation Type: Type 1 Projection: Cylindrical Enlargement factor: 100%

This drawing is the property of FPCR Environment and Design Ltd and is issued on the condition it is not reproduced, retained or disclosed to any unauthorised person, either wholly or in part without written consent of FPCR Environment and Design Ltd. Ordnace Survey material - Crown Copyright All rights reserved. Licence Number: 100019980 (Centremapslive. com)





Dry Drayton Estate Ltd & Hallam Land Management Ltd Scotland Farm, Cambridge PHOTO VIEWPOINT 2 drawn issue date LAN / GH 28 May 2021 Figure 8



Photo Viewpoint 3(i): View east from Scotland Road



Photo Viewpoint 3(ii): View east from Scotland Road



Photo Viewpoint 3 Date & time of photo: 29 March 2021,13:35 Camera make & model, & sensor format: Canon EOS 6D, FFS Horizontal Field of View: 169° Direction of View: 90°, bearing from North Camera location: 37455 61232, 50m AOD

Printing note: To give the correct viewing distance the sheet should be printed at a scale of 1:1 on A1. To be viewed at comfortable arms length.

Visualisation Type: Type 1 Projection: Cylindrical Enlargement factor: 100%

This drawing is the property of FPCR Environment and Design Ltd and is issued on the condition it is not reproduced, retained or disclosed to any unauthorised person, either wholly or in part without written consent of FPCR Environment and Design Ltd. Ordnance Survey material - Crown Copyright. All rights reserved. Licence Number: 100019980 (Centremapslive. com)



Dry Drayton Estate Ltd & Hallam Land Management Ltd Scotland Farm, Cambridge PHOTO VIEWPOINT 3 drawn issue date LAN / GH 28 May 2021 Figure 9







Photo Viewpoint 4(ii): View west from bridleway 66/18 and Scotland Road



Photo Viewpoint 4 Date & time of photo: 29 March 2021,13:36 Camera make & model, & sensor format: Canon EOS 60, FFS Horizontal Field of View: 169° Direction of View: 0°, bearing from North Camera location: 37433 61241, 50m AOD

Printing note: To give the correct viewing distance the sheet should be printed at a scale of 1:1 on A1. To be viewed at comfortable arms length.

Visualisation Type: Type 1 Projection: Cylindrical Enlargement factor: 100%

This drawing is the property of FPCR Environment and Design Ltd and is issued on the condition it is not reproduced, retained or disclosed to any unauthorised person, either wholly or in part without written consent of FPCR Environment and Design Ltd. Ordnance Survey material - Crown Copyright. All rights reserved. Licence Number: 100019980 (Centremapslive. com)



Dry Drayton Estate Ltd & Hallam Land Management Ltd Scotland Farm, Cambridge TOCT PHOTO VIEWPOINT 4 drawn issue date LAN / GH 28 May 2021 Figure 10





Photo Viewpoint 5(ii): View east from Scotland Road, just south of Dry Drayton



Photo Viewpoint 5 Date & time of photo: 29 March 2021,11:33 Camera make & model, & sensor format: Canon EOS 60, FFS Horizontal Field of View: 169° Direction of View: 90°, bearing from North Camera location: 37653 61830, 45m AOD

Printing note: To give the correct viewing distance the sheet should be printed at a scale of 1:1 on A1. To be viewed at comfortable arms length.

Visualisation Type: Type 1 Projection: Cylindrical Enlargement factor: 100%

This drawing is the property of FPCR Environment and Design Ltd and is issued on the condition it is not reproduced, retained or disclosed to any unauthorised person, either wholly or in part without written consent of FPCR Environment and Design Ltd. Ordnance Survey material - Crown Copyright. All rights reserved. Licence Number: 100019980 (Centremapslive. com)



Dry Drayton Estate Ltd & Hallam Land Management Ltd Scotland Farm, Cambridge PHOTO VIEWPOINT 5 drawn issue date LAN / GH 28 May 2021 Figure 11





Photo Viewpoint 7: View south from junction of footpath 150/4 and footpath 66/3



Photo Viewpoint 6 Date & time of photo: 29 March 2021,09:31 Camera make & model, & sensor format: Canon EOS 6D, FFS Horizontal Field of View: 87° Direction of View: 200°, bearing from North Camera location: 37485 62017, 44m AOD



Photo Viewpoint 7 Date & time of photo: 29 March 2021,11:16 Camera make & model, & sensor format: Canon EOS 6D, FFS Horizontal Field of View: 87° Direction of View: 120°, bearing from North Camera location: 36902 62480, 48m AOD

Printing note: To give the correct viewing distance the sheet should be printed at a scale of 1:1 on A1. To be viewed at comfortable arms length.

Visualisation Type: Type 1 Projection: Cylindrical Enlargement factor: 100% This drawing is the property of FPCR Environment and Design Ltd and is issued on the condition it is not reproduced, retained or disclosed to any unauthorised person, either wholly or in part without written consent of FPCR Environment and Design Ltd. Ordnance Survey material - Crown Copyright. All rights reserved. Licence Number: 100019980 (Centremapslive. com)



Dry Drayton Estate Ltd & Hallam Land Management Ltd Scotland Farm, Cambridge DCI PHOTO VIEWPOINTS 6 + 7 drawn issue date LAN / GH 28 May 2021 Figure 12 -





Photo Viewpoint 8(ii): View east along footpath 66/18

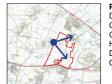


Photo Viewpoint 8 Date & time of photo: 29 March 2021,09:53 Camera make & model, & sensor format: Canon EOS 6D, FFS Horizontal Field of View: 169° Direction of View: 45°, bearing from North Camera location: 36567 61761, 50m AOD

Printing note: To give the correct viewing distance the sheet should be printed at a scale of 1:1 on A1. To be viewed at comfortable arms length.

Visualisation Type: Type 1 Projection: Cylindrical Enlargement factor: 100%

This drawing is the property of FPCR Environment and Design Ltd and is issued on the condition it is not reproduced, retained or disclosed to any unauthorised person, either wholly or in part without written consent of FPCR Environment and Design Ltd. Ordnance Survey material - Crown Copyright. All rights reserved. Licence Number: 100019980 (Centremapslive. com)



Dry Drayton Estate Ltd & Hallam Land Management Ltd Scotland Farm, Cambridge PHOTO VIEWPOINT 8 drawn issue date LAN / GH 28 May 2021 Figure 13 -





Photo Viewpoint 9(ii): View north from footpath 66/17 footbridge over the A428



Photo Viewpoint 9 Date & time of photo: 29 March 2021,13:01 Camera make & model, & sensor format: Canon EOS 60, FFS Horizontal Field of View: 169° Direction of View: 315°, bearing from North Camera location: 37287 59779, 58m AOD

Printing note: To give the correct viewing distance the sheet should be printed at a scale of 1:1 on A1. To be viewed at comfortable arms length.

Visualisation Type: Type 1 Projection: Cylindrical Enlargement factor: 100%

This drawing is the property of FPCR Environment and Design Ltd and is issued on the condition it is not reproduced, retained or disclosed to any unauthorised person, either wholly or in part without written consent of FPCR Environment and Design Ltd. Ordnace Survey material - Crown Copyright. All rights reserved. Licence Number: 100019980 (Centremapslive. com)



Dry Drayton Estate Ltd & Hallam Land Management Ltd Scotland Farm, Cambridge PHOTO VIEWPOINT 9 drawn issue date LAN / GH 28 May 2021 Figure 14





Photo Viewpoint 10(ii): View west and north from footpath 66/17



Photo Viewpoint 10 Date & time of photo: 29 March 2021,12:52 Camera make & model, & sensor format: Canon EOS 60, FFS Horizontal Field of View: 169° Direction of View: 270°, bearing from North Camera location: 37681 60277, 49m AOD

Printing note: To give the correct viewing distance the sheet should be printed at a scale of 1:1 on A1. To be viewed at comfortable arms length.

Visualisation Type: Type 1 Projection: Cylindrical Enlargement factor: 100%

This drawing is the property of FPCR Environment and Design Ltd and is issued on the condition it is not reproduced, retained or disclosed to any unauthorised person, either wholly or in part without written consent of FPCR Environment and Design Ltd. Ordnance Survey material - Crown Copyright. All rights reserved. Licence Number: 100019980 (Centremapslive. com)



Dry Drayton Estate Ltd & Hallam Land Management Ltd Scotland Farm, Cambridge PHOTO VIEWPOINT 10 drawn issue date LAN / GH 28 May 2021 Figure 15



Photo Viewpoint 11(i): View south and west along footpath 66/17



Photo Viewpoint 11(ii): View south and west along footpath 66/17



Photo Viewpoint 11 Date & time of photo: 29 March 2021,12:13 Camera make & model, & sensor format: Canon EOS 60, FFS Horizontal Field of View: 169° Direction of View: 270°, bearing from North Camera location: 37924 61357, 33m AOD

Printing note: To give the correct viewing distance the sheet should be printed at a scale of 1:1 on A1. To be viewed at comfortable arms length.

Visualisation Type: Type 1 Projection: Cylindrical Enlargement factor: 100%

This drawing is the property of FPCR Environment and Design Ltd and is issued on the condition it is not reproduced, retained or disclosed to any unauthorised person, either wholly or in part without written consent of FPCR Environment and Design Ltd. Ordnance Survey material - Crown Copyright. All rights reserved. Licence Number: 100019980 (Centremapslive. com)





Dry Drayton Estate Ltd & Hallam Land Management Ltd Scotland Farm, Cambridge PHOTO VIEWPOINT 11 drawn issue date LAN / GH 28 May 2021 Figure 16





Photo Viewpoint 12(ii): View south and west from footpath 66/17 Dry Drayton



Photo Viewpoint 12 Date & time of photo: 29 March 2021,12:03 Camera make & model, & sensor format: Canon EOS 60, FFS Horizontal Field of View: 164° Direction of View: 225°, bearing from North Camera location: 38052 61879, 31m AOD

Printing note: To give the correct viewing distance the sheet should be printed at a scale of 1:1 on A1. To be viewed at comfortable arms length.

Visualisation Type: Type 1 Projection: Cylindrical Enlargement factor: 100%

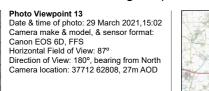
This drawing is the property of FPCR Environment and Design Ltd and is issued on the condition it is not reproduced, retained or disclosed to any unauthorised person, either wholly or in part without written consent of FPCR Environment and Design Ltd. Ordnance Survey material - Crown Copyright. All rights reserved. Licence Number: 100019980 (Centremapslive. com)

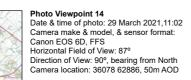
St Peters and St Pauls Church Dry Drayton



Dry Drayton Estate Ltd & Hallam Land Management Ltd Scotland Farm, Cambridge PHOTO VIEWPOINT 12 drawn issue date LAN / GH 28 May 2021 Figure 17







Printing note: To give the correct viewing distance the sheet should be printed at a scale of 1:1 on A1. To be viewed at comfortable arms length.

Visualisation Type: Type 1 Projection: Cylindrical Enlargement factor: 100% This drawing is the property of FPCR Environment and Design Ltd and is issued on the condition it is not reproduced, retained or disclosed to any unauthorised person, either wholly or in part without written consent of FPCR Environment and Design Ltd. Ordnance Survey material - Crown Copyright. All rights reserved. Licence Number: 100019980 (Centremapslive. com)



Dry Drayton Estate Ltd & Hallam Land Management Ltd Scotland Farm, Cambridge TOCI PHOTO VIEWPOINTS 13 + 14 drawn issue date LAN / GH 28 May 2021 Figure 18



Photo Viewpoint 16: View east from bridleway 48/4



Photo Viewpoint 15 Date & time of photo: 29 March 2021,10:24 Camera make & model, & sensor format: Canon EOS 60, FFS Horizontal Field of View: 87° Direction of View: 60°, bearing from North Camera location: 35734 62029, 51m AOD

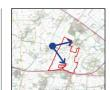


Photo Viewpoint 16 Date & time of photo: 29 March 2021,10:05 Camera make & model, & sensor format: Canon EOS 60, FFS Horizontal Field of View: 87° Direction of View: 60°, bearing from North Camera location: 36045 61842, 46m AOD

Printing note: To give the correct viewing distance the sheet should be printed at a scale of 1:1 on A1. To be viewed at comfortable arms length.

Visualisation Type: Type 1 Projection: Cylindrical Enlargement factor: 100%

This drawing is the property of FPCR Environment and Design Ltd and is issued on the condition it is not reproduced, retained or disclosed to any unauthorised person, either wholly or in part without written consert of FPCR Environment and Design Ltd. Ordnance Survey material - Crown Copyright. All rights reserved. Licence Number: 100019980 (Centremapslive. com)



Dry Drayton Estate Ltd & Hallam Land Management Ltd Scotland Farm, Cambridge PHOTO VIEWPOINTS 15 + 16 drawn issue date LAN / GH 28 May 2021 Figure 19 -



Photo Viewpoint 17: View east from Childerley



Photo Viewpoint 18: View north from bridge over the A428

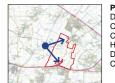


Photo Viewpoint 17 Date & time of photo: 29 March 2021,10:14 Camera make & model, & sensor format: Canon EOS 60, FFS Horizontal Field of View: 87° Direction of View: 45°, bearing from North Camera location: 35667 61705, 54m AOD

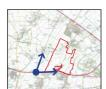


Photo Viewpoint 18 Date & time of photo: 29 March 2021,14:23 Camera make & model, & sensor format: Canon EOS 60, FFS Horizontal Field of View: 87° Direction of View: 10°, bearing from North Camera location: 35185 59827, 73m AOD

Printing note: To give the correct viewing distance the sheet should be printed at a scale of 1:1 on A1. To be viewed at comfortable arms length.

Visualisation Type: Type 1 Projection: Cylindrical Enlargement factor: 100%

This drawing is the property of FPCR Environment and Design Ltd and is issued on the condition it is not reproduced, retained or disclosed to any unauthorised person, either wholly or in part without written consent of FPCR Environment and Design Ltd. Ordnance Survey material - Crown Copyright. All rights reserved. Licence Number: 100019980 (Centremapslive. com)



Dry Drayton Estate Ltd & Hallam Land Management Ltd Scotland Farm, Cambridge DCI PHOTO VIEWPOINTS 17 + 18 drawn issue date LAN / GH 28 May 2021 Figure 20 -





Photo Viewpoint 20: View south from Byway 150/2 at Lolworth



Photo Viewpoint 19 Date & time of photo: 29 March 2021,14:46 Camera make & model, & sensor format: Canon EOS 60, FFS Horizontal Field of View: 87° Direction of View: 225°, bearing from North Camera location: 38630 61595, 26m AOD



Photo Viewpoint 20 Date & time of photo: 29 March 2021,10:51 Camera make & model, & sensor format: Canon EOS 6D, FFS Horizontal Field of View: 87° Direction of View: 120°, bearing from North Camera location: 36440 63633, 46m AOD

Printing note: To give the correct viewing distance the sheet should be printed at a scale of 1:1 on A1. To be viewed at comfortable arms length.

Visualisation Type: Type 1 Projection: Cylindrical Enlargement factor: 100% This drawing is the property of FPCR Environment and Design Ltd and is issued on the condition it is not reproduced, retained or disclosed to any unauthorised person, either wholly or in part without written consent of FPCR Environment and Design Ltd. Ordnance Survey material - Crown Copyright. All rights reserved. Licence Number: 100019980 (Centremapslive. com)



Dry Drayton Estate Ltd & Hallam Land Management Ltd Scotland Farm, Cambridge PHOTO VIEWPOINTS 19 + 20 drawn issue date LAN / GH 28 May 2021 Figure 21 -



scotlandfarm-cambridge.co.uk