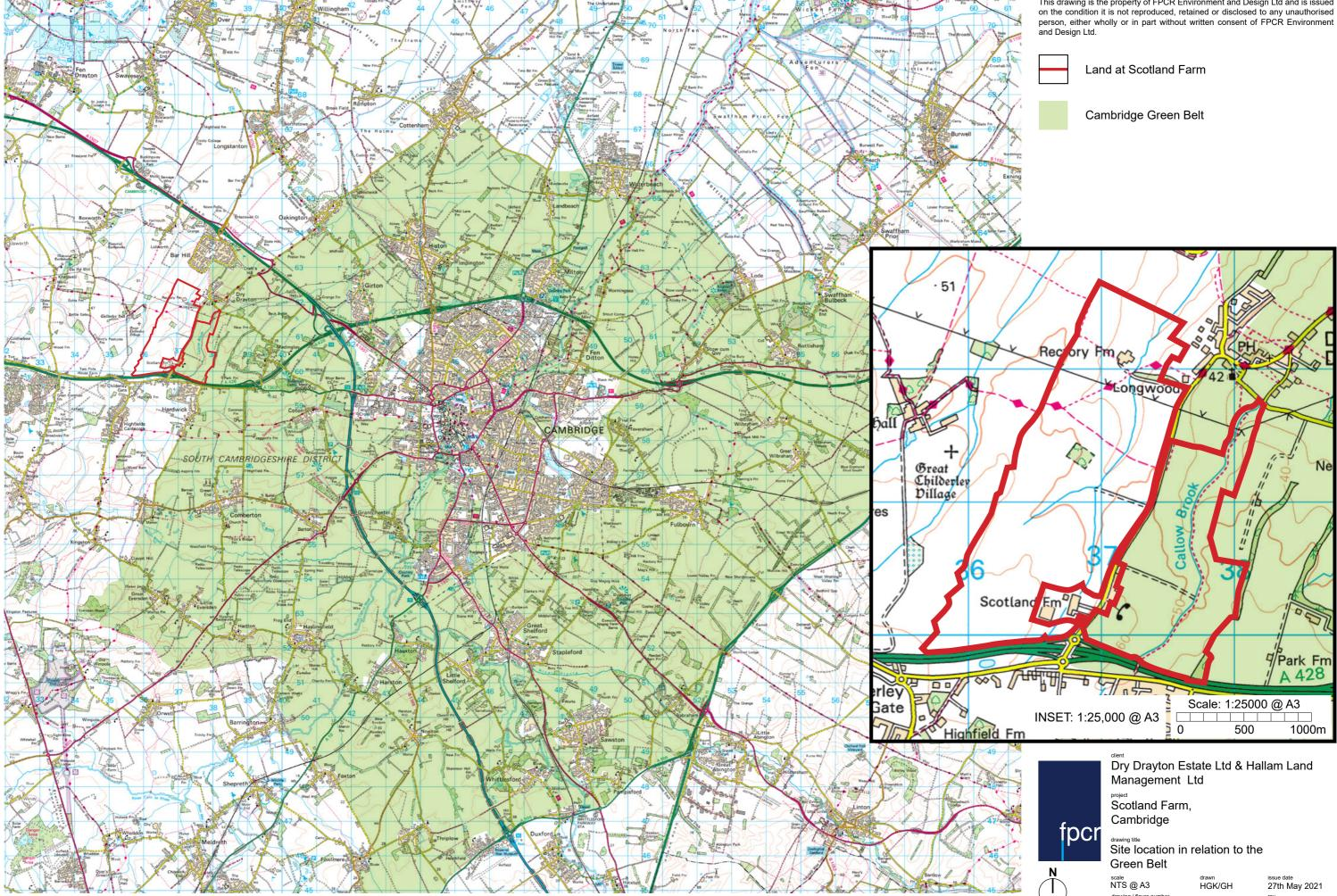




GREEN BELT APPRAISAL FIGURES

Prepared on behalf of: Dry Drayton Estate Ltd & Hallam Land Management

By: FPCR Environment & Design Ltd

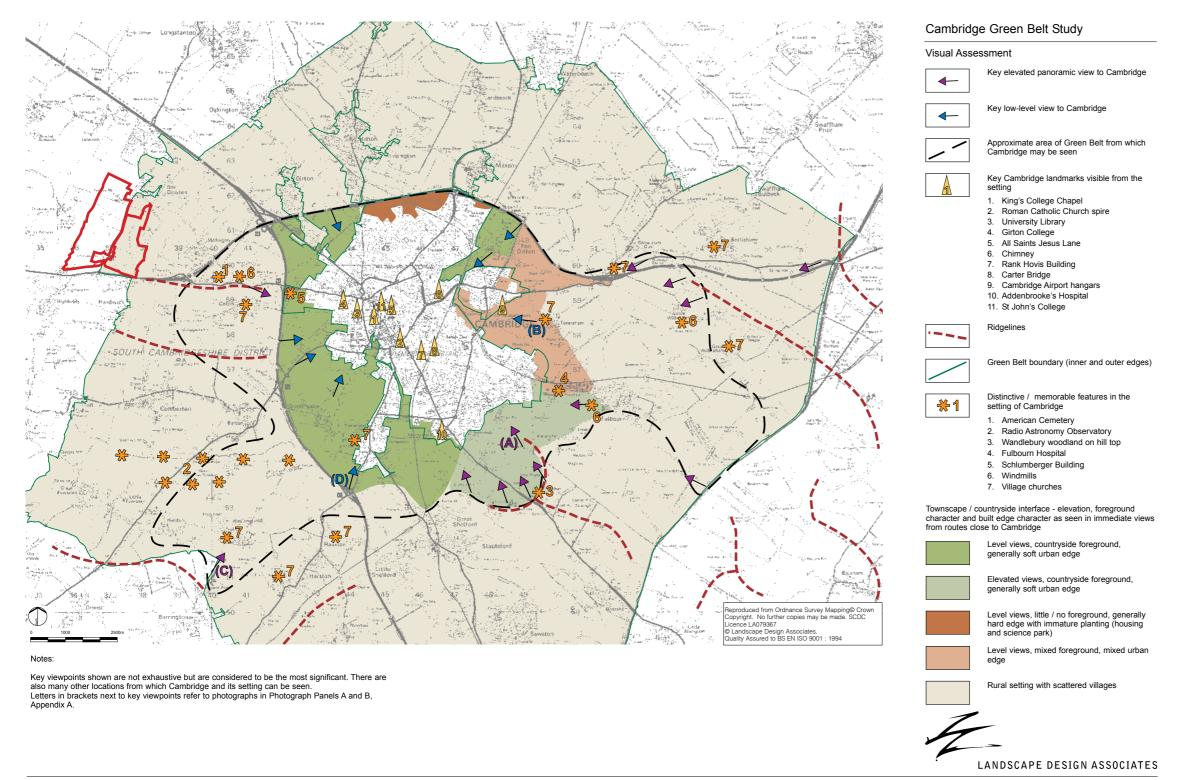


FPCR Environment and Design Ltd, Lockington Hall, Lockington, Derby, DE74 2RH = 1: 01509 672772 = e: mail@fpcr.co.uk = w: www.fpcr.co.uk masterplanning = environmental assessment = landscape design = urban design = ecology = architecture = arboriculture

This drawing is the property of FPCR Environment and Design Ltd and is issued



drawing / figure numbe Figure 1



 CHKD. PB
 APP.
 PB
 DATE
 September 2002

 SCALE NTS
 STATUS
 Draft
 DWG. No.
 1641LP/06

 x00apphaDamwan/841/641/1061
 05
 05
 05
 05

Peterborough Tel : 01733 310471

FPCR Environment and Design Ltd, Lockington Hall, Lockington, Derby, DE74 2RH = 1: 01509 672772 = e: mail@fpcr.co.uk = w: www.fpcr.co.uk masterplanning = environmental assessment = landscape design = urban design = ecology = architecture = arboriculture This drawing is the property of FPCR Environment and Design Ltd and is issued on the condition it is not reproduced, retained or disclosed to any unauthorised person, either wholly or in part without written consent of FPCR Environment and Design Ltd.



Land at Scotland Farm



Dry Drayton Estate Ltd & Hallam Land Management Ltd

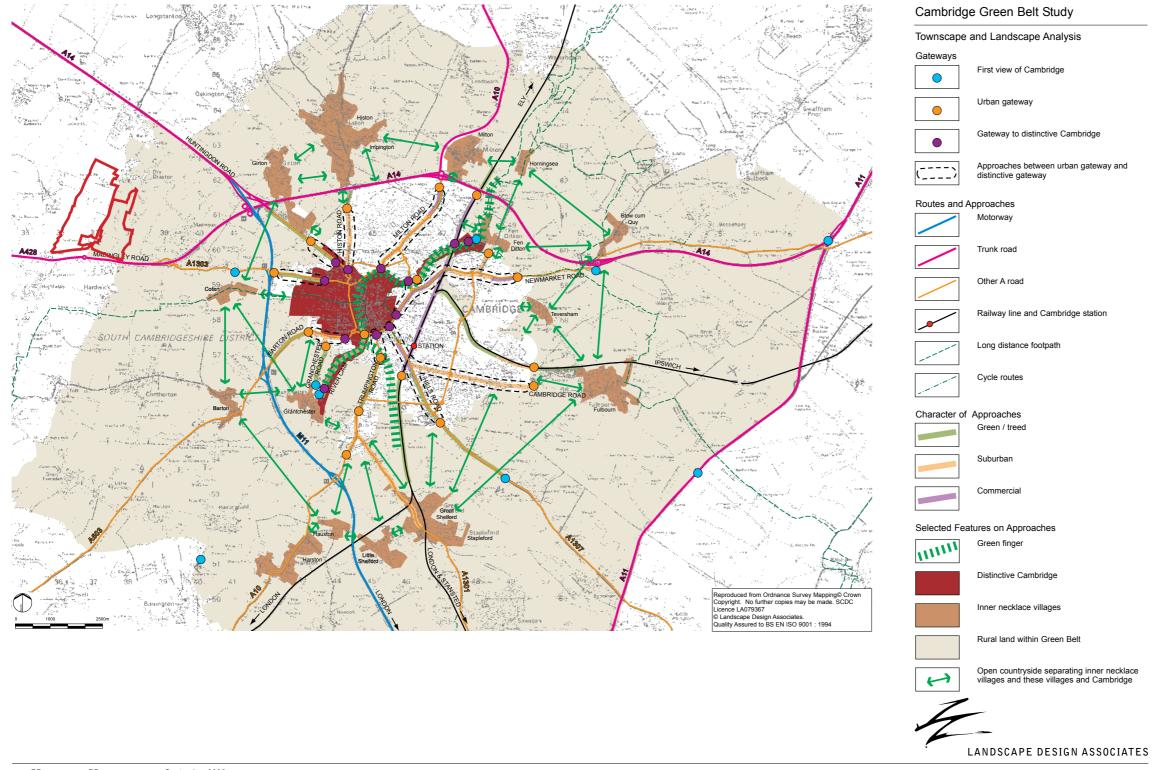
Scotland Farm, Cambridge

2002 Green Belt Study Visual Assessment Plan

> ^{drawn} HGK/GH



issue date 27th May 2021 ^{rev}



снкр. РВ APP. PB DATE September 2002 STATUS Draft DWG. No. 1641LP/07 SCALE NTS

Peterborough Tel : 01733 310471

FPCR Environment and Design Ltd. Lockington Hall. Lockington. Derby. DE74 2RH = t: 01509 672772 = e: mail@focr.co.uk = w: www.focr.co.uk masterplanning = environmental assessment = landscape design = urban design = ecology = architecture = arboriculture

This drawing is the property of FPCR Environment and Design Ltd and is issued on the condition it is not reproduced, retained or disclosed to any unauthorised person, either wholly or in part without written consent of FPCR Environment and Design Ltd.



Land at Scotland Farm



Dry Drayton Estate Ltd & Hallam Land Management Ltd

Scotland Farm, Cambridge

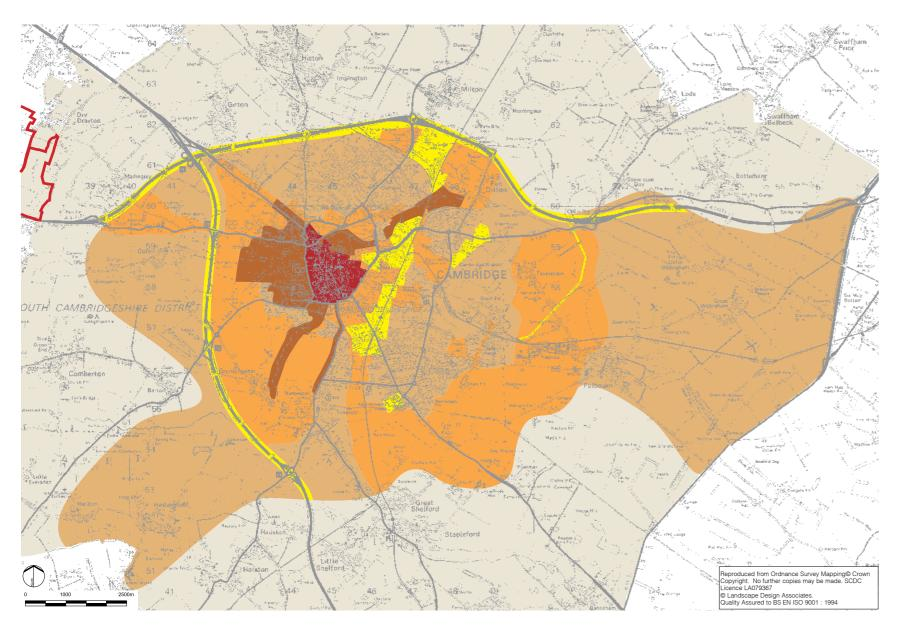
2002 Green Belt Study Landscape and Townscape Analysis

^{drawn} HGK/GH

scale





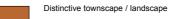




Townscape and Landscape Role and Function

Visually cohesive historic core

This is the compact medieval core. Elements such as historic street pattern, building type, scale, architectural style, detailing and materials all generate a strong sense of the story of the city.



These are areas defined as specifically recognisable and distinctive to the city. They include townscape and landscape components such as quintessential views, the interaction of buildings forming spaces or the setting to local events, landform, backdrops to the city, areas of rich biodiversity, historic approach routes and landmarks of positive character. These areas, frequently contiguous with the historic core, often borrow from or bestow character to them.





These are areas of townscape / landscape which support the character of the historic core and areas distinctive to the city. They provide the backdrop and ambience, and bolster the sense of place of the city and its approaches.



These are areas of townscape / landscape which are an integral part of the city and its environs, but lack individual distinction, or do not play a significant contribution to the setting of the city.



These are areas or elements which detract from the distinctive and special character of the city and its setting.

Outer Rural Areas of the Green Belt

These are areas of landscape from which distinct I hese are areas of landscape from which distinct views of the city are scarce or absent. The function of this landscape is in providing a backdrop to views of the city, and in providing a setting for approaches to connective, supportive and distinctive areas of townscape and landscape.



снкр. **РВ** APP. PB DATE September 2002 SCALE NTS STATUS Draft DWG. No. 1641LP/08 41/1641 08

FPCR Environment and Design Ltd, Lockington Hall, Lockington, Derby, DE74 2RH = t: 01509 672772 = e: mail@fpcr.co.uk = w: www.fpcr.co.uk masterplanning = environmental assessment = landscape design = urban design = ecology = architecture = arboriculture Peterborough Tel : 01733 310471

This drawing is the property of FPCR Environment and Design Ltd and is issued on the condition it is not reproduced, retained or disclosed to any unauthorised person, either wholly or in part without written consent of FPCR Environment and Design Ltd.



Land at Scotland Farm



Dry Drayton Estate Ltd & Hallam Land Management Ltd

Scotland Farm, Cambridge

2002 Green Belt Study Townscape and Landscape Role

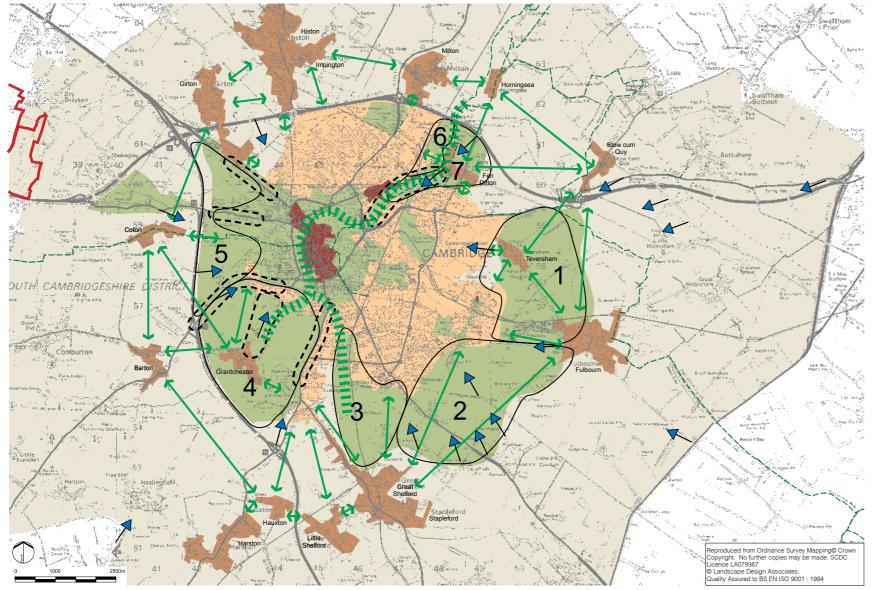
^{drawn} HGK/GH



scale

^{issue date} 27th May 2021 rev

-



Areas of landscape close to the city with particular qualities to be safeguarded

1. East of City Views to Cambridge, including historic core. Open countryside between Cherry Hinton, Teversham and Fulbourn. Fen and Fen edge landscapes integral to the setting of

Cambridge. Conservation area, footpaths, county wildlife site.

- Gog Magog Hills Elevated panoramic views of Cambridge within its rural setting. Countryside provides foreground to these views. Undeveloped rural character of backdrop to Cambridge in Undeveloped rural character of backdrop to Cambridge in views from the west. Distinctive landscape of rolling chalk hills with beech woodland on hill tops. Conservation sites with public access (Beechwood Local Nature Reserve and Wandlebury Country Park).
- Green edge to city.
- South of City Green finger forming open approach to Cambridge on railway line from London and Stanstead.
 Rural foreground in key views of Cambridge.
 Open countryside between Great Shelford and Cambridge.
 Green edge to city.

 Granchester High quality and distinctive landscape merging with soft green edge of Cambridge. Open countryside between Granchester and Cambridge Open countryside between Granchester and Camb forms rural foreground to key views of Cambridge. Historic and cultural connections with the city. Green finger (Cam corridor). Distinctive footpath approach to Cambridge. Conservation Area (Granchester).

- 5. West of City High quality landscape merging with soft green edge of Cambridge. Close proximity of distinctive university buildings to the
- Views from long distance footpath (Harcamlow Way).
- Between Railway Line and River Cam Open and rural setting to River Cam and railway approach.
- North East Carn Corridor High quality landscape and distinctive approach to City along river corridor. 7. Green edge to city.
- Green finger (Cam corridor). Open countryside between Fen Ditton and Cambridge. Views from long distance footpath (Fen Rivers Way) and cycle routes

Historic Core Rural land Inner necklace villages Open countryside separating inner necklace 5 villages and these villages and Cambridge mm Green finger Distinctive and supportive townscape / landscape Key views of Cambridge <---Short and / or characteristic approaches to _ _ _ _ . distinctive Cambridge (____/ Long distance footpath Cycle routes Peripheral areas with particular qualities to be safequarded (see list) Townscape or landscape that is not distinctive or supportive, or part of the rural setting of Cambridge. These areas, or their influence, should not be allowed to expand and threaten the special qualities of Cambridge and its

Cambridge Green Belt Study

Special Qualities to be Safeguarded



setting.

CHKD. PB APP. PB DATE September 2002

SCALE NTS DWG. No. 1641LP/09 STATUS Draft

This drawing is the property of FPCR Environment and Design Ltd and is issued on the condition it is not reproduced, retained or disclosed to any unauthorised person, either wholly or in part without written consent of FPCR Environment and Design Ltd.



Land at Scotland Farm



Peterborough Tel : 01733 310471

Dry Drayton Estate Ltd & Hallam Land Management Ltd

Scotland Farm, Cambridge

2002 Green Belt Study Special Qualities Plan

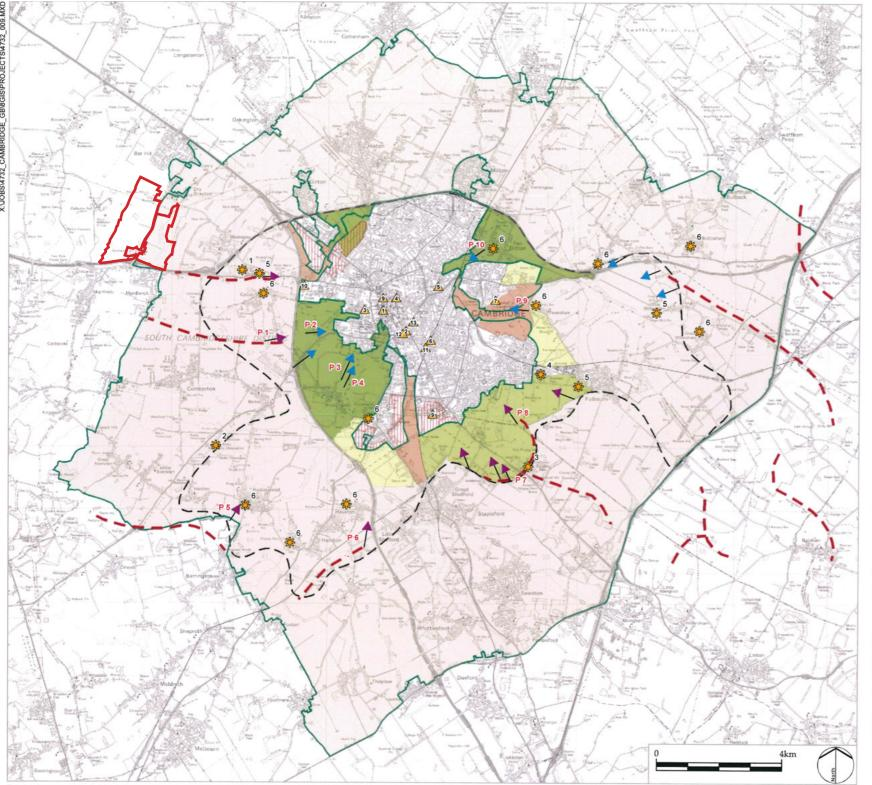
drawing / figure number Figure 5

scale

drawn HGK/GH

issue date 27th May 2021 rev

-



This drawing may contain: Ordnance Survey material by permission of Ordnance Survey on behalf of the Controller of Her Majesty's Stationery Office © Crown Copyright, All rights reserved. 2015 Reference number 0100031673. OS Open data / © Natural England / © DEFRA / © DECC / © English Heritage. Contains Ordnance Survey data © Crown copyright and database right 2015 | Aerial Photography - World Imagery:



ISSUED BY	Peterborough	T: 01733 310 471	
DATE	November 2015	DRAWN	MPa
SCALE @A3	1:90,000	CHECKED	RK
STATUS	Final	APPROVED	ChC

DWG. NO. 4732_009

No dimensions are to be scaled from this drawing. All dimensions are to be checked on site. Area measurements for indicative purposes only.

© LDA Design Consulting Ltd. Quality Assured to BS EN ISO 9001 : 2008

Sources: Ordnance Survey, Cambridge City Council

This drawing is the property of FPCR Environment and Design Ltd and is issued on the condition it is not reproduced, retained or disclosed to any unauthorised person, either wholly or in part without written consent of FPCR Environment and Design Ltd.



Land at Scotland Farm



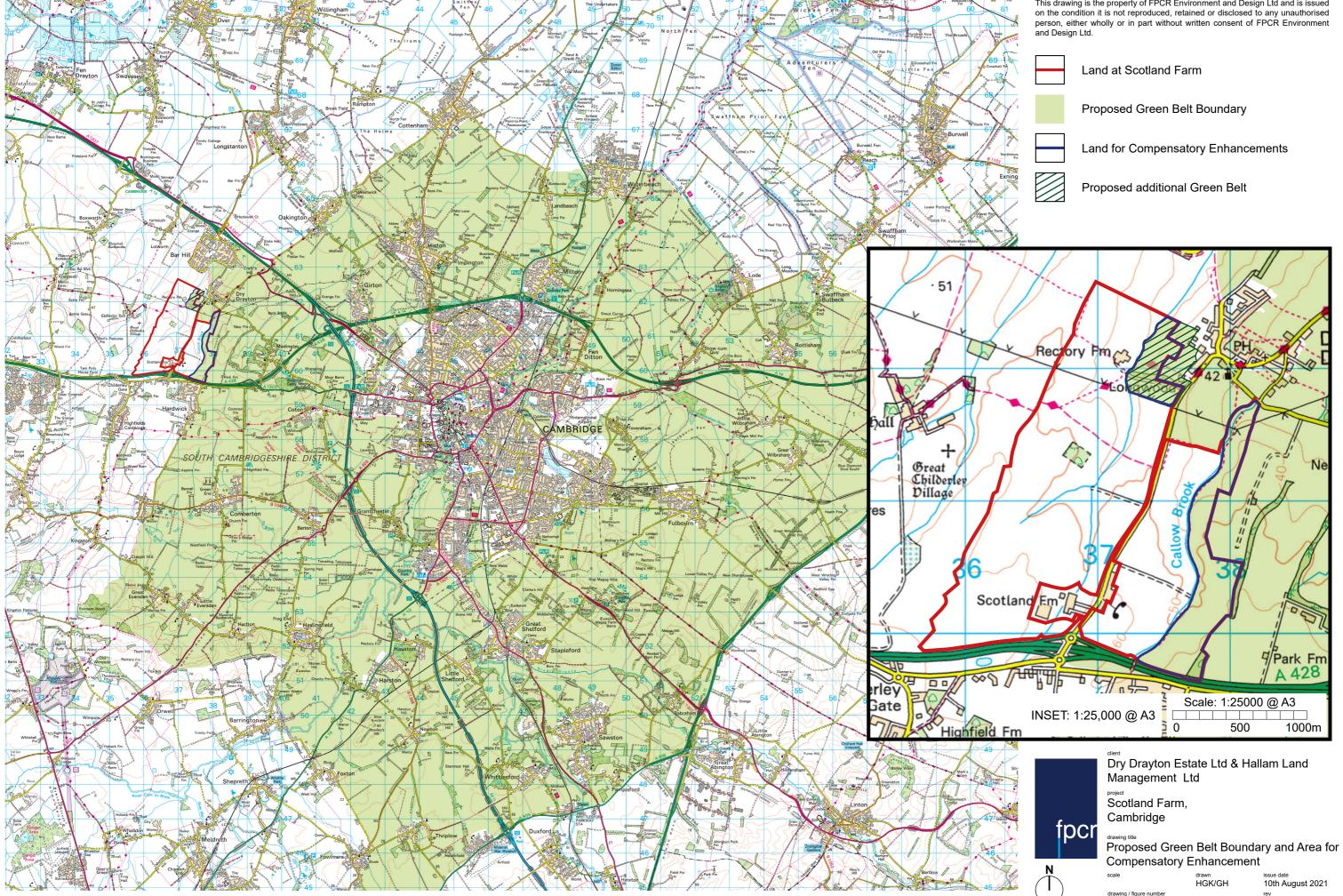
Dry Drayton Estate Ltd & Hallam Land Management Ltd

Scotland Farm, Cambridge

2015 Inner Green Belt Study Visual Assessment

Figure 6

^{drawn} HGK/GH issue date 27th May 2021 rev



FPCR Environment and Design Ltd, Lockington Hall, Lockington, Derby, DE74 2RH = t: 01509 672772 = e: mail@fpcr.co.uk = w: www.fpcr.co.uk masterplanning = environmental assessment = landscape design = urban design = ecology = architecture = arboriculture

This drawing is the property of FPCR Environment and Design Ltd and is issued











scotlandfarm-cambridge.co.uk