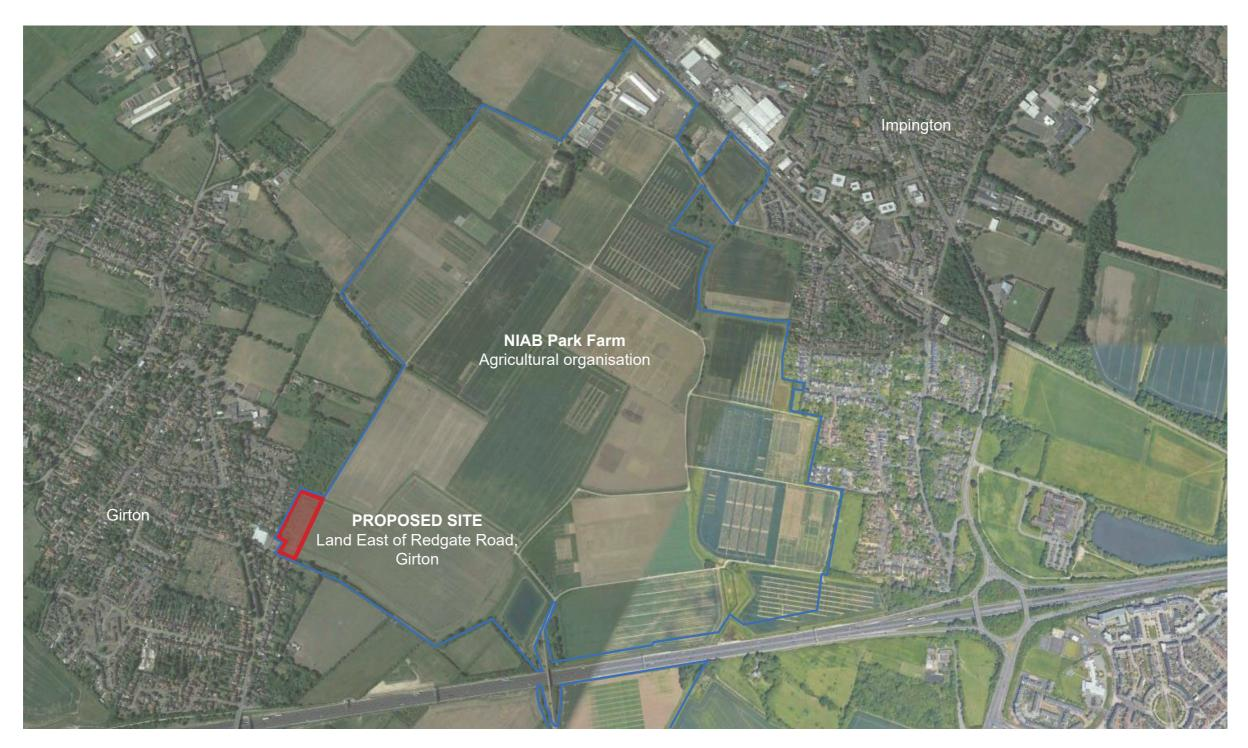


NIAB Park Farm - Prospective Site Feasibility Study

Land East of Redgate Road, Girton

Issue 01, 06.12.2021

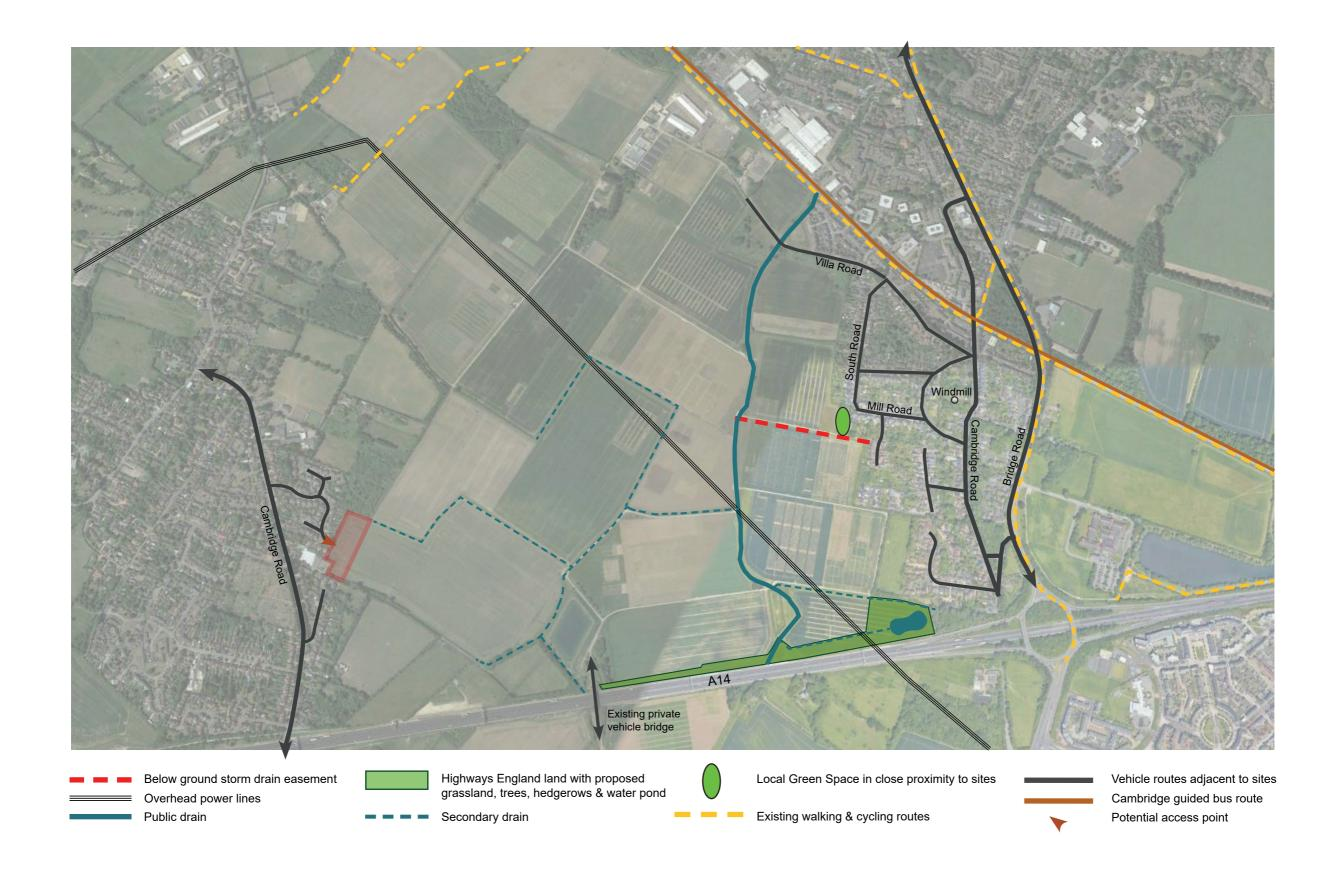


PHP Architects have been invited to develop an early feasibility proposal for a parcel of land East of Redgate Road, Girton (red outlines above), which is located within NIAB Park Farm's wider land ownership (blue outline above).

The site has previously been submitted to South Cambridgeshire District Council as part of their call for sites programme.

This document provides feasibility study for the site to illustrate potential development opportunities, including scale/area, access, connectivity, flood relief and biodiversity/habitat improvement.







Parameters Plan

pHp architects




Aerial photo with indicative flood risk from rivers taken from Gov.uk

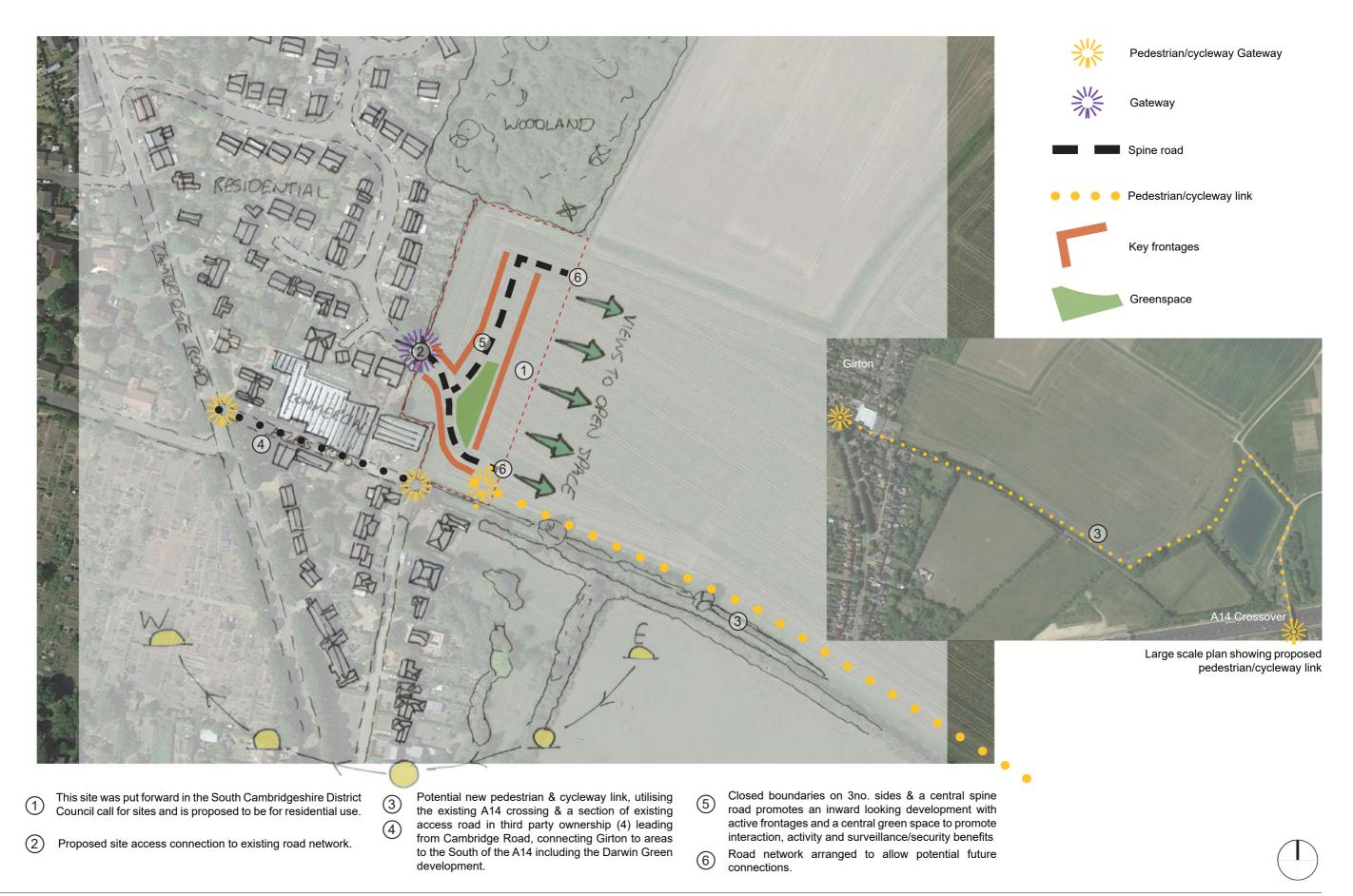


Aerial photo with indicative flood risk from surface water taken from Gov.uk

Flood Maps

pHp architects









① Site 3 - 28 dwellings (all houses)

2 Scope to lower sections of fields under client's ownership to reduce flood risk, if required, and also deliver a local reduction in flood risk on neighbouring downstream areas

Potential opportunity for new pedestrian & cycleway links, utilising the existing A14 crossing to connect Histon & Impington and Girton to areas to the South of the A14

