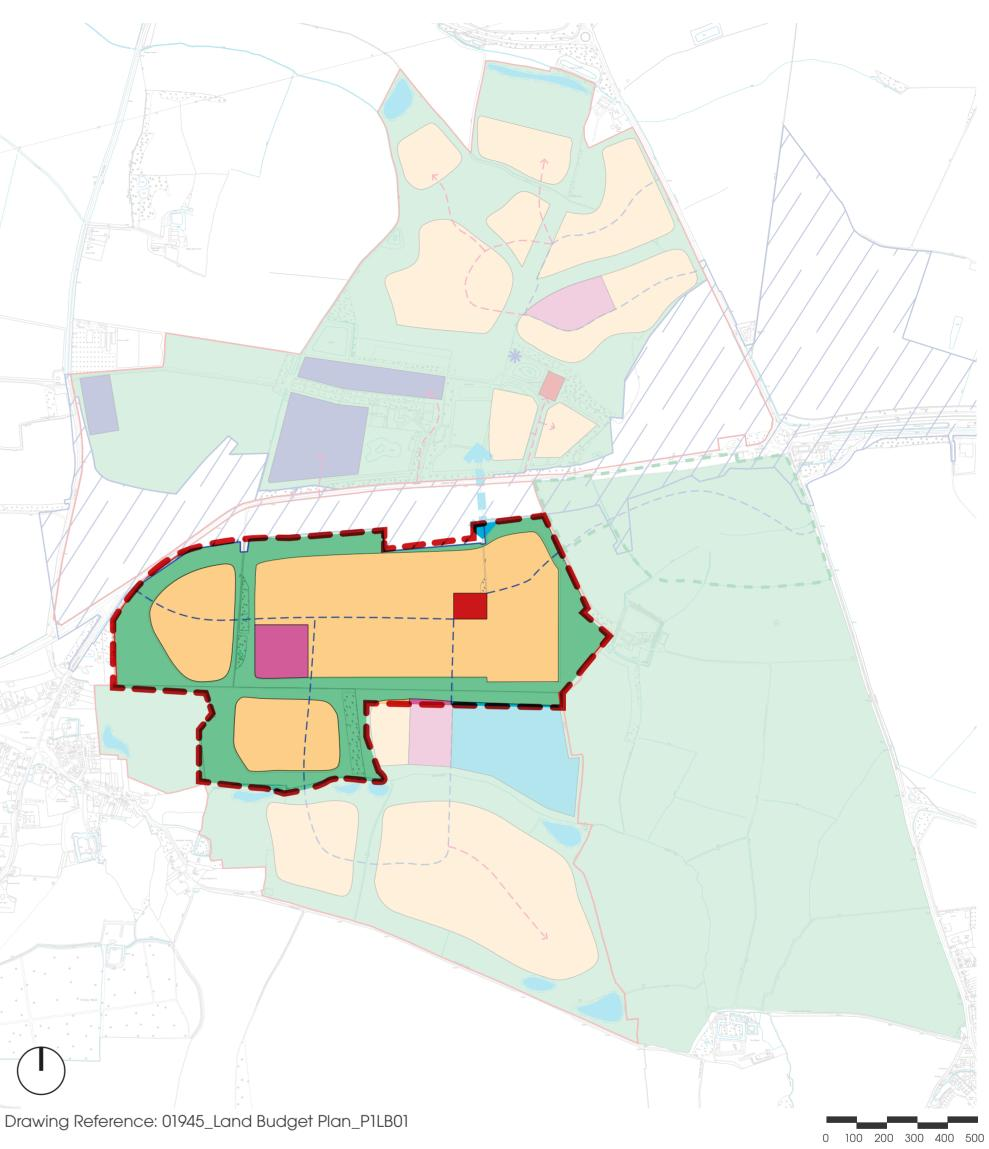
#### Appendices

## Initial phase (2000 homes) Land Budget Summary

	CCfE ownership			Other ownership	
Land Uses	NE area	NW area	SW area	Option Agreement Land	Totals
Residential	39.4	0.0	57.25 (95.2)	5.2	139.8
Employment	0.0	1.8	0.0	10.9	12.8
Mixed Use	0.0	0.0	1.0	0.5	1.5
Secondary Ed.	0.0	0.0	11.0	0.0	11.0
Primary Ed.	3.0	0.0	3.0 (6.0)	0.0	9.0
Open Space (including grey and blue infr. and est-west rail)	38.6	22.9	78.5	32.7	172.8
A428 works area within site boundary	19.5	18.7	15.0	1.6	54.8
Site Area (ha)	100.5	43.5	206.6	51.0	401.7
N. of homes at 35dph	1380		2004 (3331)	182	4893
Total		4711			



#### Key

Site development boundary
Residential
Employment
Mixed Use
Secondary Education
Primary Education

/	

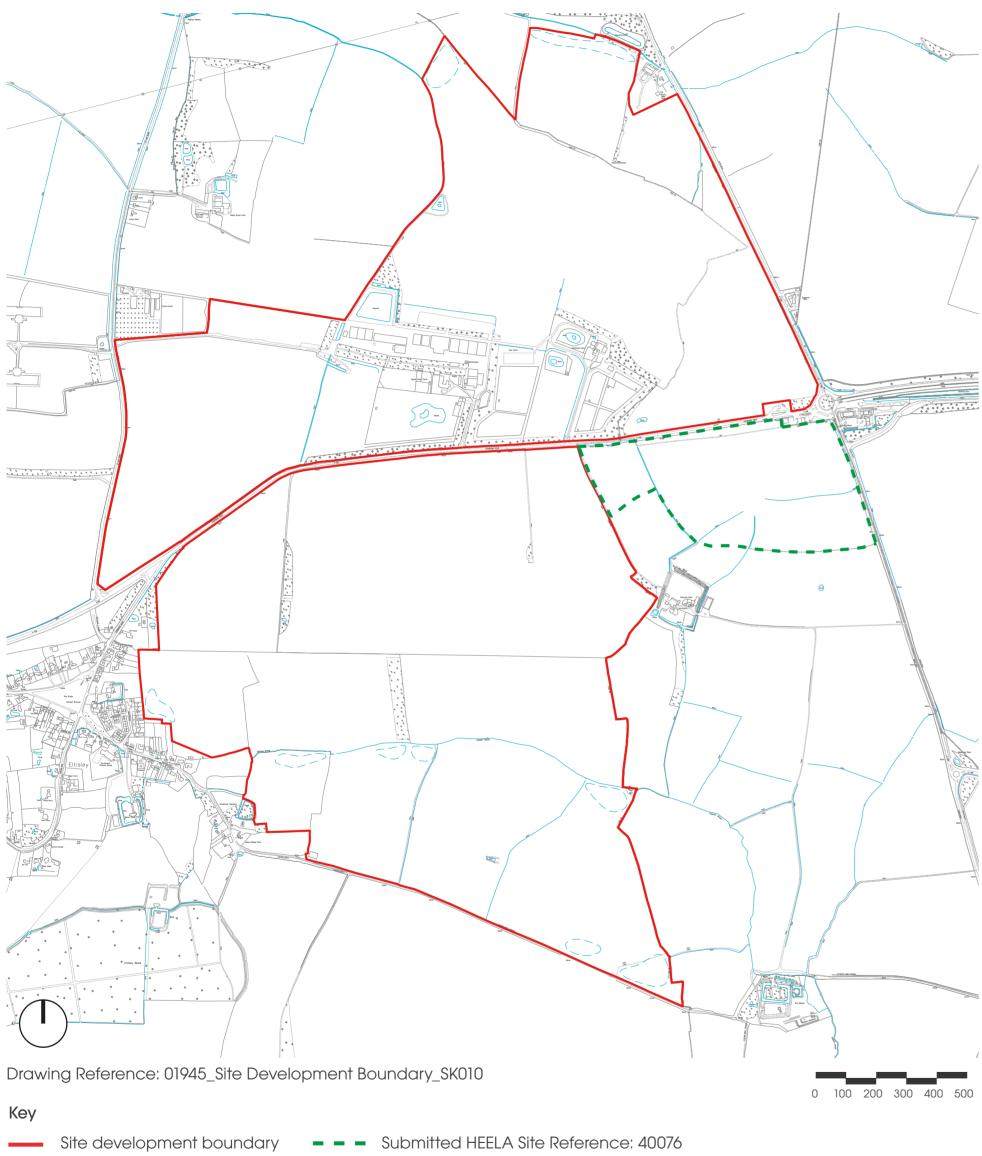
#### A428 Works Area

Open Space (including proposed woodlands, existing trees, formal sports, food growing, grey and blue infrastructure and East-West rail)

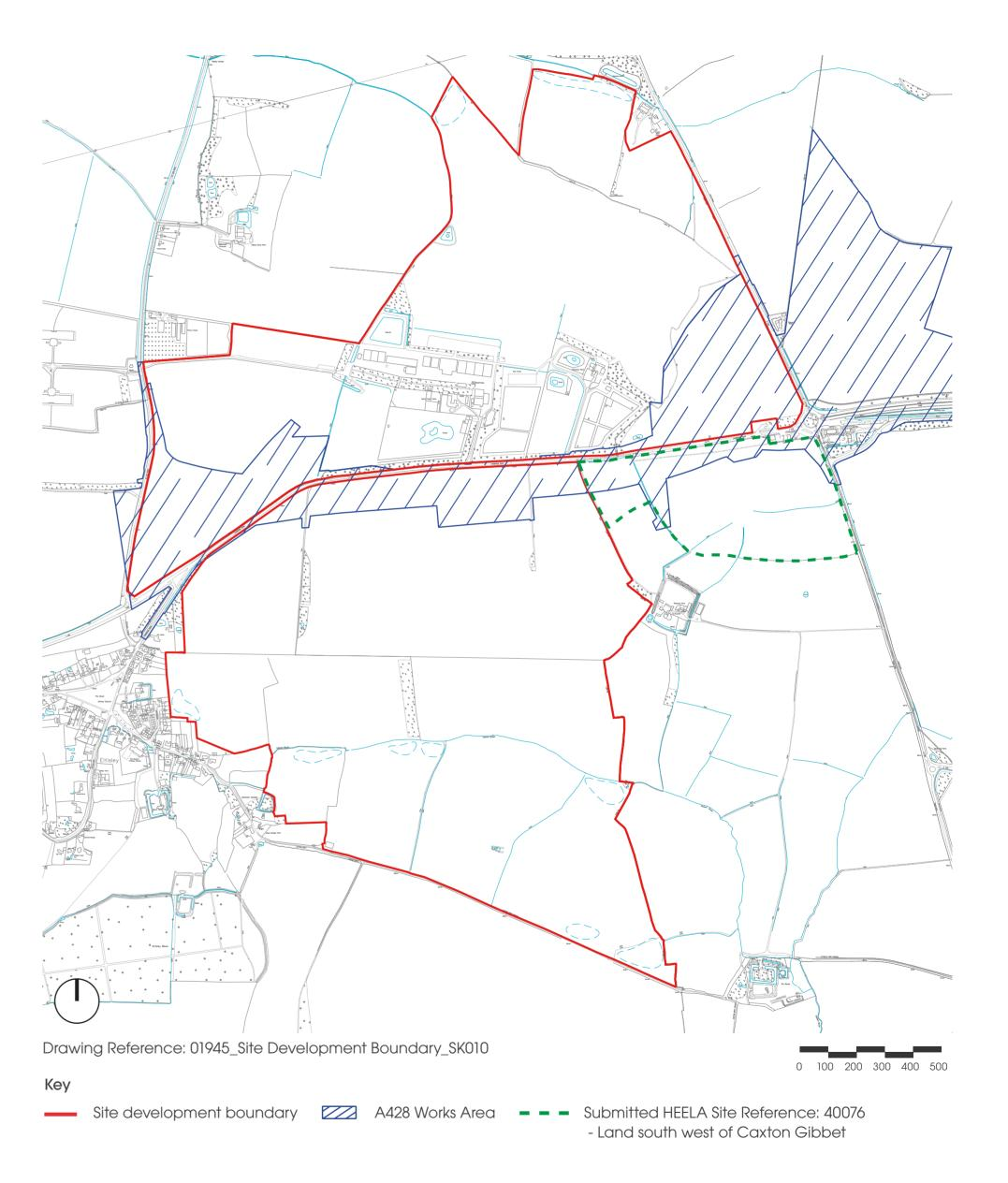
---- Indicative Primary Route Network

- ---- Indicative Secondary Route Network
- <-> Sustainable Travel Connection
  - Community Facilities
  - Transport Hub
- Indicative SuDS

### Site development boundary



- Land south west of Caxton Gibbet



LITTLE STEPS BECOME GREAT STRIDES - A VISION FOR THE KINGSFIELDS



# Little Steps become Great Strides A Vision for the Kingsfields





itp architects masterplanners placemakers