## LAND AT CAMBRIDGE ROAD HARDWICK Delivering Sustainable Growth

Hill Residential Ltd and Chivers Farms (Hardington) LLP

## Updated 2021

© Terence O'Rourke Ltd 2021. All rights reserved. No part of this document may be reproduced in any form or stored in a retrieval system without the prior written consent of the copyright holder.

All figures (unless otherwise stated) © Terence O'Rourke Ltd 2020.

Based upon the 2021 Ordnance Survey Mastermap vector data with the permission of the Ordnance Survey on behalf of Her Majesty's Stationery Office, © Crown copyright. Terence O'Rourke Ltd. Licence No. 100019980.

Based upon the 2021 Ordnance Survey 1:25,000 raster map vector data with the permission of the Ordnance Survey on behalf of Her Majesty's Stationery Office, © Crown copyright. Terence O'Rourke Ltd. Licence No. 100019980.

Contains OS data © Crown copyright and database right 2021. Licensed under the Open Government Licence v3.0.

Contains public sector information licensed under the Open Government Licence v3.0. Published by The Environment Agency

Aerial imagery © Getmapping pl

# LAND AT CAMBRIDGE ROAD, HARDWICK Delivering Sustainable Growth

Hill Residential Ltd and Chivers Farms (Hardington)LLP

### Contents

- Introduction
- Hardwick
- The Site
- The Opportunity
- The Vision

# **Executive summary**

This Developing Framework Document demonstrates that Land at Cambridge Road, Hardwick, has the potential to deliver high quality and sustainable growth on an arterial and direct public transport link into Cambridge and is in a unique position to deliver on the themes and objectives of the new local plan. The site should therefore be identified for housing in the Greater Cambridge Partnership Local Plan.

The document demonstrates that the site is suitable, available and deliverable with respect to the provision of a sustainable housing development that has potential to help meet local housing need and also deliver significant improvements to the village and its community.

Specifically, the document demonstrates that the site is located adjacent to existing facilities, including the village primary school, and provides a unique opportunity to deliver a new walkable neighbourhood whilst also restoring the nucleated form of the village with a new community heart at its core.

The development framework demonstrates the development potential of the site and the opportunity to create a high quality, sensitively planned and sustainable new neighbourhood with limited impact on the local environment.

Specifically, the document also demonstrates that new housing would:

- Be contiguous with the existing settlement edge and benefit from excellent public transport links.
- Have excellent pedestrian and cycle links to nearby shops and community facilities on Cambridge Road and the local Hardwick Community Primary School, thereby promoting the concept of a walkable neighbourhood.
- Benefit from attractive leisure and public amenity both within the site and the immediate locality.
- Provide a strong landscape setting based on the site's landscape features, such as the existing boundary hedges, and not harm the objectives and purposes of the Cambridge Green Belt in this location.
- Achieve significant natural capital gains and diversification of the open space offer in the village.

It also demonstrates that the site is a logical location

for the release of green belt, being visually contained and benefiting from strong, well-defined landscape boundaries that will provide a robust new defensible green belt boundary, which can be augmented with additional landscape structure planting.

Based on the initial analysis of the site and its context, some preliminary design principles have been developed. Hill will engage with local residents, the parish council and planning authority to discuss and develop these further to ensure a sensitive design response is achieved.



# 1.0 Introduction

### Purpose of the document

This Development Framework Document has been prepared on behalf of Hill Residential and Chivers Farms, in respect of Land off Cambridge Road, Hardwick (herein referred to as 'the site') and is submitted to the council in support of representations submitted by Hill and Chivers Farms.

This document provides an initial introduction to the village of Hardwick, its attributes and deficiencies. A further summary environmental analysis of the site and its context, including its contribution to the Cambridge Green Belt and the local landscape's visual amenity is also provided.

The document concludes with our vision and conceptual layout for the proposed residential site allocation, with specific emphasis on how the site is well placed to address the environmental and social challenges that the district will experience over the life of the new local plan and beyond.

The vision therefore explores how the four key themes of the new local plan could be addressed through an appropriate development framework and the highest design standards. The conceptual vision and the formative influences described within, follow preliminary technical assessment and supplement a Landscape and Visual Appraisal and Green Belt Assessment also submitted with these representations.

Further updates to this vision document (December 2021) include a further detailed assessment of public open space provision in the village, a further detailed review of the sites contribution to local and national green belt purposes and an updated and more refined masterplan including resolution of a broad green infrastructure strategy and green belt compensatory measures.

The revised masterplan also includes further detail on how a new, defensible green belt boundary could be established and how new open space provision could address significant deficits across the village while also meeting the aims of the GCP's regional Green Infrastructure Strategy.





#### LAND AT CAMBRIDGE ROAD HARDWICK

We have extensive experience of delivering bespoke, high quality developments with organisations from many different backgrounds in the public and private sectors. We carefully select our partners to ensure we are totally committed to the combined cause of the project. We will bring together expertise and experience giving us flexibility, speed of response and a coherent approach to unlock the potential of the site.

Hill is a major housebuilder delivering in excess of 1,500 homes per annum throughout the south east of England. Our principal development offices are in London and Cambridge.

For over 20 years, Hill has delivered many awardwinning housing developments, achieving or exceeding a wide range of important design and quality criteria. Hill has established a reputation for creating high quality, award winning developments, distinguished by inspirational design, creative use of materials, sustainable strategies and meticulous attention to detail.

Hill was founded in 1999 on partnering principles, and working collaboratively lies at the heart of our business. As a developer, we actively seek out opportunities for collaborative working and joint ventures are a core element of our business activity. Working in partnership with landowners, local authorities and other housing partners is key to everything we do successfully. We believe that by coming together to produce projects, we can combine the skill sets and resources of our teams with our partners to outperform all participants' objectives and goals.



LAND AT CAMBRIDGE ROAD HARDWICK



### 2.0 Hardwick

Hardwick is a village of approximately 2,700 people located on a broad low ridgeline in the Clayland Hills. Unlike the Gog Magog Hills to the east, the Clayland Hills are relatively well settled. Hardwick is one of a linear string of settlements between Cambridge in the east and Cambourne in the west which historically have grown along a key arterial route into the city. The following section provides a brief introduction to the village, its key characteristics and attributes.

### A village that is well connected

Hardwick lies to the south of the A428 between Cambridge and Cambourne about 5 miles to the west of Cambridge.

Hardwick is a 'Group Village' as defined in the adopted 2018 South Cambridgeshire Local Plan (Policy S/10), having services and facilities which allow 'only some of the basic day-to-day requirements of their residents to be met without the need to travel outside the village.' The site, however, provides a clear and demonstrable opportunity to significantly improve the village's community and retail facilities whilst also delivering the most sustainable growth.

The local plan should re-examine the adopted framework in favour of supporting development sites on principal transport corridors, focussing growth in the most accessible locations.

Hardwick lies on an arterial and direct bus route into Cambridge city. The service is frequent (approx. every 20 minutes) and takes approximately 28 minutes to Cambridge city centre. Future infrastructure improvements include a high-quality public transport link between Cambourne and Cambridge. The combined authority has announced that it will deliver this link as part of its plans for a Cambridgeshire Autonomous Metro (CAM). This will provide high quality public transport connections between Hardwick, Cambridge and the wider sub-region, further enhancing the village's potential to support sustainable growth.

On the basis of current and potential growth potential in the village, we believe that the settlements hierachy standing should be elevated to a *minor rural centre*.



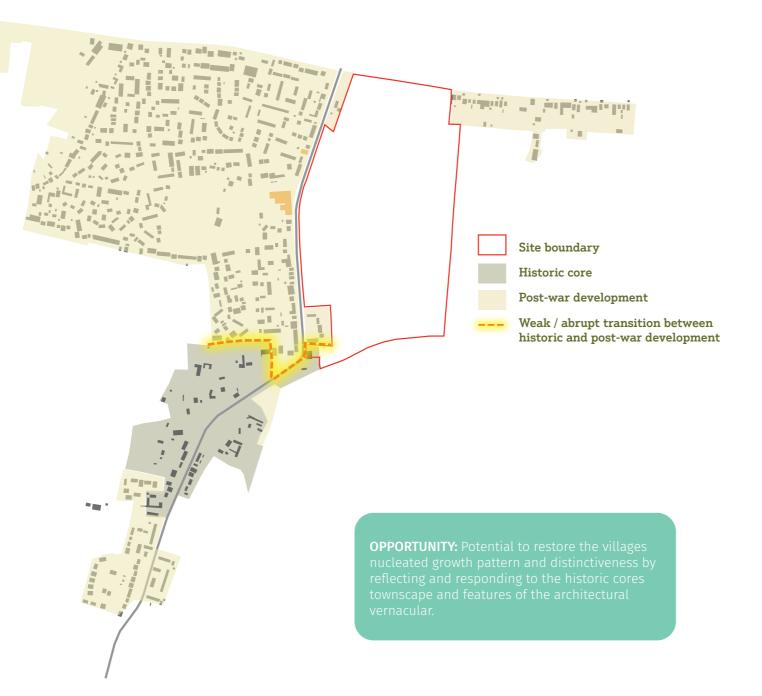
### A village with two distinct townscapes

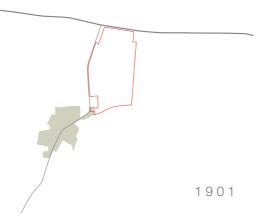
Hardwick has expanded greatly since the 1960s. Historically, the village consisted of a small and dispersed cluster of residential properties to the south. Limes Estate, built in the 1970s, more than doubled the size of the village and there are now approximately 1,020 households.

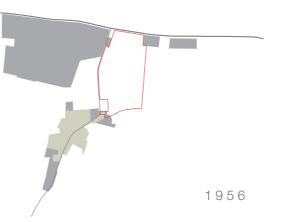
This rapid growth was focussed in a landholding to the north of the historic core, between Cambridge Road and St Neots Road. Growth was unbalanced, resulting in the loss of the nucleated form of the historic settlement.

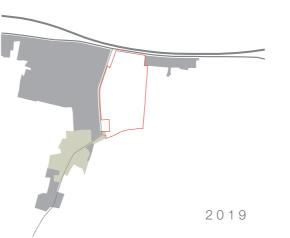
The fabric of the historic and modern developments were equally poorly integrated. A single vehicular route connects the two developments. This transition is weak and relatively abrupt meaning that the historic core to the south of the village is perceived almost as a separate entity severed from the suburban development to the north.

Hardwick remains a village characterised by two distinct townscapes; **the historic core** and **post-war suburban developmen**t.











### Historic growth

- A low density, historic element consisting of a loose grain of residential properties which share a varied relationship with Main Street, often with a substantial setback.
- The architectural vernacular is varied with many properties typical of South Cambridgeshire.
- Properties are set within an established and strong landscape structure of mature street trees and hedgerows.
- Strong sense of place and character typical of rural Cambridgeshire, contributing to the distinctiveness of the district.





### Post war development

- A low density, suburban townscape typical of post-war development.
- Weak streetscene with little soft landscape and ancillary open spaces with limited function or amenity value.
- Architectural style displaying very few features in common with the typical local vernacular.
- Weak sense of place which contributes little to the distinctiveness of the district and has a weak relationship with its rural setting.

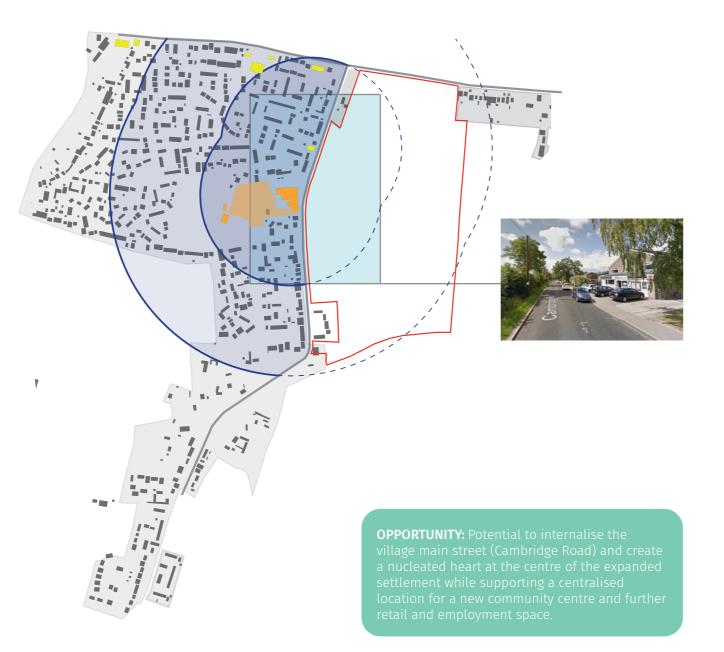
### A village lacking a unified heart

Facilities are generally poor for a settlement of its size. The village currently has a primary school, sports pavilion and single convenience store. The village also currently has no community centre although one will be delivered in the near future following funding through S106 contributions.

Hardwick's un-nucleated recent growth pattern has resulted in the principal vehicular access to the village following the settlement's northern and eastern settlement edge. The village's primary school is also located on the settlement's edge and so activity and footfall are concentrated along the two peripheral roads. Local amenities, as a result, are limited and also located around the periphery of the village (along Cambridge Road and St Neots Road).

Retail units are also dispersed over a large area rather than within a centralised and concentrated hub meaning that the village currently lacks a unified heart.

The site is uniquely located to assist in restoring the village core and has the ability to integrate the isolated line of residential development along St Neots Road into the village.





### Sports and Recreation

Currently a single large recreational space exists at Egremont Road with provision for cricket, football, skate and MUGA which will partly be lost in favour of a new community centre, funded by S106 contributions from recent development in the village. The pitches are in relatively good condition but are deficient against the existing local quantity standard and provide limited opportunities for youth sport or alternative active recreation opportunities.

The pitches are central to the village, adjacent to the school and existing village amenities. The large majority of the village is within the Fields in Trust Accessibility standard and so with further enhancements and supplementary provision to the east of Cambridge Road could reduce the current deficit and diversify the existing sport offer.

There is currently no indoor sports facilities and this is something that could be addressed through the proposals with potential for improvements and incorporation in the existing community centre.

Existing outdoor sport and recreation amenity: Quantity Requirement @ 1.6ha/1000pop: 4.35ha Current village wide provision: 3.33ha Surplus / deficit: -1.02ha



### Informal Open Space

Informal open space in the village is extremely limited. There is a significant deficit across Hardwick, with current provision present as three small fragmented and ancillary spaces at Lanxton Avenue, Ellison Lane and Meridian Close. The spaces are in poor condition and of limited value consisting of amenity grass and a small number of trees.

The three spaces are distributed in such a way that the large majority of Hardwick is within the Fields in Trust accessibility standard. The old core of the village is outside of this walkable area. However, the spaces are so small and fragmented that in reality, they will only function as small doorstep play spaces for adjoining properties only. The reality, in actuality, is that the village does not have any spaces that would satisfy Fields in Trust or local classifications of informal open space. There is therefore a significant deficit that needs to be addressed.

### Existing Informal Open Space amenity:

Quantity Requirement @ 1.6ha/1000pop: **1.09ha** Current village wide provision: **0.48ha** Surplus / deficit: **-0.61ha** 



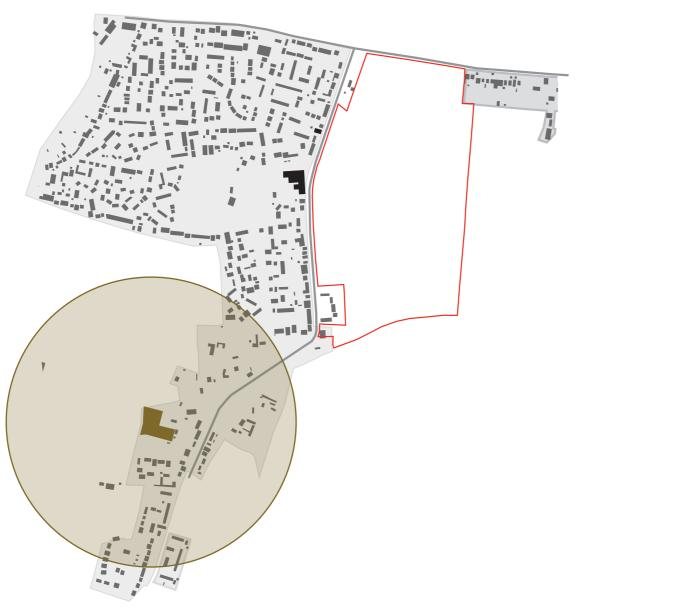
### Allotments

There is a single allotment gardens to the south of the village which represents a significant underprovision across the village. The allotments are in significant demand and while of good quality, need to be supplemented with further community gardens, allotments and orchards throughout the village, particularly to the north.

The large majority of the village sits outside of the Fields in Trust accessibility standard walking distance.



Quantity Requirement @ 0.4ha/1000pop: **1.09ha** Current village wide provision: **0.49ha** Surplus / deficit: **-0.60ha** 



### **Equipped Play areas**

There is a very significant deficit in equipped and informal play space across the village. There are two equipped play areas, equivalent to LEAPs which are both centrally located and are well used. These serve a small proportion of the village and are located adjacent to the primary school and playing pitches meaning the compounded draw for residents is relatively large. However, there are large areas of the village that are not within walking distance of an informal or equipped play area.

Existing play is in relatively good condition but is mostly targeted at younger children with limited opportunities for older age groups.

The future play strategy should seek to diversify the existing play offer with additional active, natural and explorative play spaces seeking to reduce the significant deficit across the village.



### Existing playspace amenity:

Quantity Requirement @ 0.8ha/1000pop: 2.18ha

Current village wide provision: 0.39ha

Surplus / deficit: **-1.74ha** 

LAND AT CAMBRIDGE ROAD HARDWIC



### 3.0 The site

The site comprises two agricultural fields adjacent to the north eastern edge of the settlement.. The following section demonstrates how the site's specific physical attributes allow for significant sustainable development capacity.

### **Environmental Context**

With the exception of green belt, the site is not covered by any form of environmental designation and, although there is an area of registered park and garden to the north east of the site, the proposals would have no effect on its visual amenity, character or setting.

Land at Cambridge Road also has limited potential to harm ecologically valued sites or heritage assets.

The site lies to the north of the Port Way / Whitwell Way; identified as a key long distance recreation route linking the wider landscape to the historic core of Cambridge. There are two links to the trail from the south of the village / historic core but limited direct connectivity from the post-war development to the north.

**OPPORTUNITY:** With the exception of its green belt designation, the site is unconstrained by statutory protection. Localised resources including trees and ecological assets are concentrated along the site boundaries and could be integrated into the development.




St. Neots Road and the A428 corridor beyond, following the site's northern boundary

### Visual openness

A preliminary landscape and visual appraisal found that the local pattern of topography, vegetation and development limits the extent to which the proposed site is visible in the landscape. Views are largely restricted to locations within 1km of the site boundary. Although a small number of views are available from the wider landscape, it was determined that, where they occur, the pattern of landform and landscape structure, or viewing distance itself, significantly reduces the degree of visual effect.

Inter-visibility with the site is limited to two adjacent public roads / residential streets and a small number of locations on three public rights of way directly to the south of the site, within 0.8km of the boundary. The site has a broad and gentle south westerly aspect, falling more steeply towards the southern boundary. It is this slope that is most exposed to views from these locations. Simple measures, such as excluding development from the south western slope, could ensure that only land which is the most visually contained is developed.

**OPPORTUNITY:** Preliminary landscape and green belt appraisals have concluded that the site has a relatively high capacity for development and could include significant compensatory improvements to the Cambridge Green Belt.





### **Green Belt Strategy**

The masterplan strategy has sought to respond to the existing wider landscape, settlement and landform pattern. Preservation of this historic pattern and its interplay between built form and open landscape is critical to preserving the areas strong sense of place, distinct identity of rural settlements and setting of Cambridge City.

These considerations are founded on a comprehensive Landscape and Visual Appraisal and analysis of the sites contribution to the Cambridge Green Belt purposes.

The principal findings are that Hardwick is a Gault Clay ridgeline settlement. It lies on the top of a broad settled plateau; an area of broadly level, slightly elevated land which forms the wider landform enclosure to Cambridge city. The plateau, due to its favourable landform, has historically been settled and seen reasonable growth and expansion over the 20th century, particularly along principal transport routes such as Hardwick and the A428.

The landform then falls away to the base of the Cam valley. The slopes themselves are relatively undulating and unsettled, forming an area of open land which separates the ridgeline settlements with the valley settlements at the base of the slope.

The open slopes are a key landscape feature which contributes to the setting of Cambridge and is characteristic of the wider landscape.

The site partially sits on the top of the ridge, at comparable elevations to the large majority of Hardwick and partially (on the south eastern edges) on the dip slopes.

The development strategy will seek to preserve the open slopes and ensure that the development is consistent with the wider settlement pattern.

A further key finding, which has been a critical finding of early feasibility studies, is that there is a substantial gap between Hardwick and adjacent settlements to the north and east, at Madingley and Coton respectively.

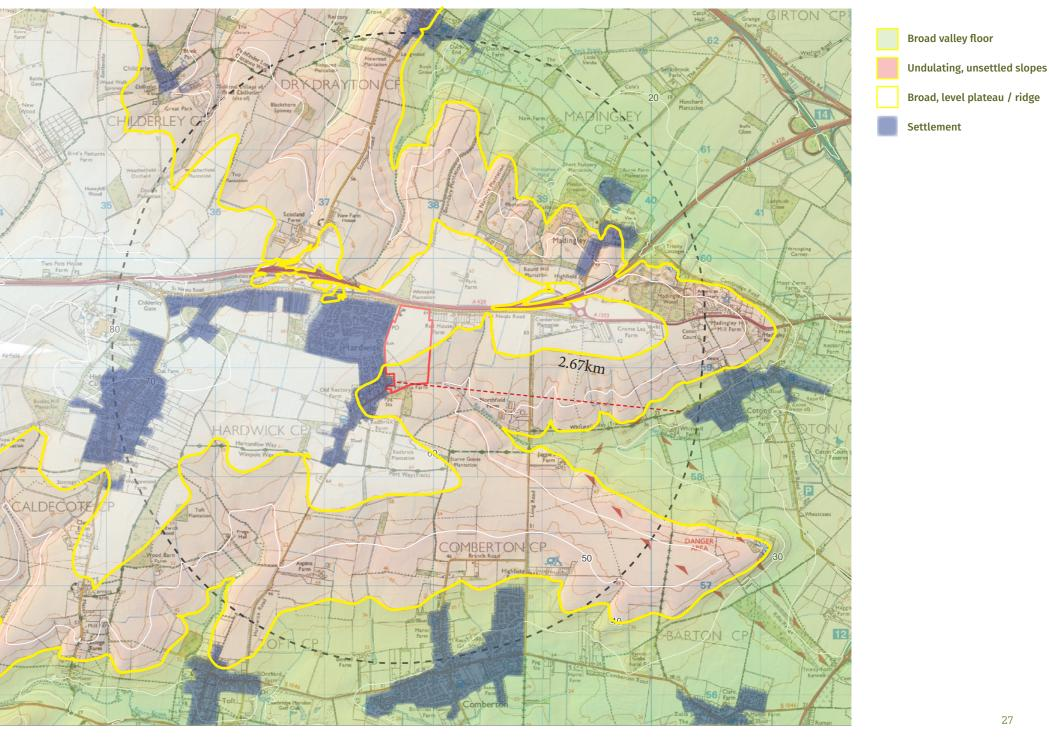
This capacity testing has confirmed that Hardwick can accommodate some growth on the eastern edge without eroding the setting or distinct identity of these villages. Development of the site would not result in, or contribute significantly, to coalescence.

Indeed, and in summary, the GB assessment submitted in support of the sites allocation for residential mixed use development concluded that the site does not contribute to the Cambridge Green Belt purpose 1 and provides only a relatively limited contribution for Cambridge Green Belt purposes 2 and 3.

Release for development will have only a minormoderate impact on adjacent Green Belt and would result in only moderate overall harm if released. This moderate harm would be further reduced by the considerable mitigation measures that could be incorporated into the masterplan being proposed.

The development strategy will seek to ensure that a new defensible boundary prevents any growth eastwards and preserves the remaining and substantial gap from further future development.

The proposals would significantly improve access for recreation and result in significant increases in habitat improvements and resultant biodiversity gains.



### Accessibility

- Existing community facilities including the primary school and convenience store on the periphery of the village currently have a significantly under-utilised catchment. The site itself is almost entirely within a 500m catchment of these community facilities and, uniquely, has the potential to deliver a large amount of growth within a particularly small walkable neighbourhood.
- ↔ Access to the site is possible from two aspects directly onto the primary road network, providing opportunities for pedestrian and cycle links to the south of the village, off site footpath network and cycleway on St. Neots Road.
  - The village's principal access is via Cambridge Road, a street with a relatively indistinct character and which creates a poor sense of arrival to the village.

**OPPORTUNITY:** The site is uniquely placed to support new growth within a 500m walking zone of the existing primary school and local retail facilities.





### Linear development on St. Neots Road with a weak association with the village.

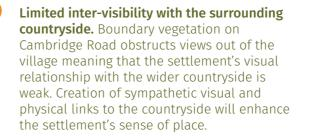
Development of the site will provide new pedestrian and cycle links between outlying development and central village facilities.

2 Site interface with Cambridge Road at Bin Brook provides opportunities to create segregated cycle way links between the north and south of the village through new green infrastructure.

**Peripheral primary road** adjacent to the site boundary currently provides access to the village and community facilities. Cambridge Road is a single carriageway with limited on street or central parking. Despite limited traffic numbers, the road experiences poor flow during peak times, particularly at school drop, due to the number of cars parked in the highway adjacent to existing facilities.









LAND AT CAMBRIDGE ROAD HARDWIC



## 4.0 The opportunity

An initial appraisal of the existing settlement and its local environment has revealed that the site has a high capacity for development. Its location adjacent to existing community facilities and existing sustainable transport corridors can support sustainable growth but also deliver substantial benefits for the existing community.

### The opportunity 4.0


### Sustainable growth in South Cambridgeshire

The dynamics of modern-day communities and economies has evolved. Awareness of macro scale environmental issues has improved over the latter half of the last century and there is now a pressing need for the new local plan to balance the opposing forces of delivering growth with climate change and the degradation of our natural environment.

Using space efficiently has become an increasingly pertinent design principle. Solutions should now permeate through all tiers of strategic planning and design; through appropriate growth strategies, setting demanding sustainability standards and supporting growth where the cohesiveness and viability of existing communities can also be improved.

In this same light, we have explored a vision which makes the most resourceful use of space and so intensifies land use without compromising the very foundation of the area's distinct character.

Multi-functional, high performance landscapes delivering significant natural capital gains should underpin the master plan framework and weave through a fabric of highly efficient and varied mixed use, low car development.





Promoting wellbeing and equality



### Delivering quality places



### Sustainable growth in South Cambridgeshire

Land at Cambridge Road, Hardwick, has the potential to deliver high quality, sustainable development in Greater Cambridge. New transport infrastructure improvements and shifts in travel culture provide new opportunities to explore low car developments, thereby maximising the site's natural capital potential. This should be a key principal of future development.

The result will be new opportunities to re-imagine the street with a much greater emphasis on the community, with active living is at its heart.



LAND AT CAMBRIDGE ROAD HARDWIC



### 5.0 The vision

ill envisages an exemplar and bespoke residential evelopment. The vision seeks to positively respond the region's environmental, social and economic hallenges by delivering the most sustainable growth nd significant improvements to the settlements ifrastructure and facilities. Land to the north east of Hardwick will be a vibrant, high quality and distinctive extension to the existing settlement, reflecting the special character of the surrounding area. - mart lifting

The development will apply best practice design and will pioneer new environmental, social and community ideals to realise the vision. Providing a supportive environment, both built and socially, will create a healthy and active rural community that people will want to live in.

1 New village heart

- **2** Central multi-functional village green
- **3** Formal recreation
- 4 Country park

**5** Secondary gateway to the village

6 Green links

## The vision

------

and the second

1557

Our vision is to create a place that enlivens and enriches the existing village and has a strong emphasis on place-quality, the highest sustainability credentials, community infrastructure and a mixed and balanced demographic.

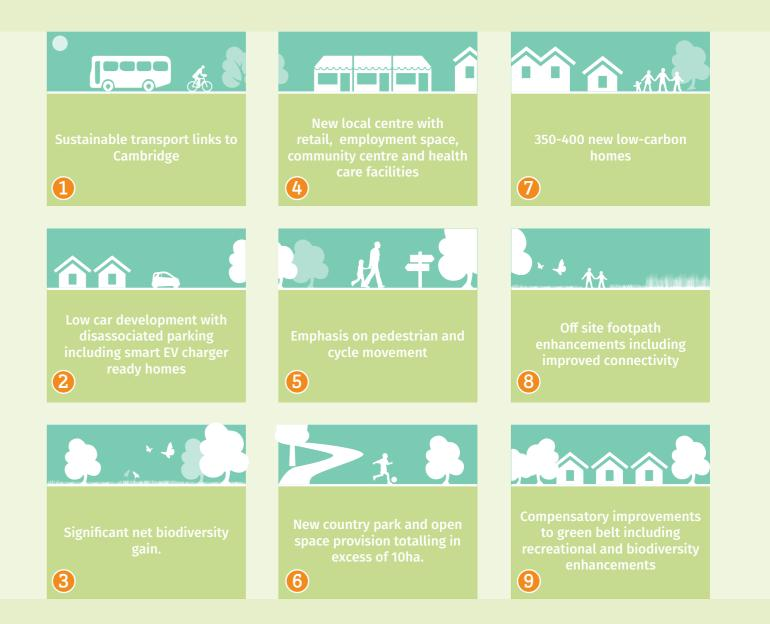
### Augmenting the community

Hardwick is categorised as a Group village in the existing local plan as it has fewer services and facilities allowing only some of the basic day-to-day requirements of their residents to be met without the need to travel outside the village. Most pertinently, however, is that Hardwick is distinct from the very large majority of the other settlements classified as 'Group villages' in that it is considerably larger and located on a key arterial transport route. It is in an ideal location to support sustainable growth and its settlements hierachy standing should be elevated to a minor rural centre.

The vision responds first to the existing village and community, exploring benefits that could be delivered, addressing deficiencies and local needs. The Hardwick Village Plan (December 2018) provides a summary of local opinion, identifying key aspects of the village that could be improved.

The site is perfectly located to address many of these community needs including the delivery of new community facilities, improvement to Cambridge Road and diversification and expansion of the recreation offer in the village. Importantly, the development reaches a critical mass, sufficient to support and deliver new facilities and open space which will address the current and significant deficiencies in the village. The development will therefore be transformational, turning an existing commuter settlement into a vibrant and cohesive community.





### Creating a village centre and connecting the village with the countryside

The new village centre will become the social heart, where residents from the new and existing communities can meet and come together. Opportunities for residents to invest time to foster community ownership and stewardship, will strengthen community spirit and, coupled with a wide choice of housing, specifically aimed at different and local demographics, a mixed, vibrant rural community will be able to thrive.

The centre will incorporate new community facilities including retail and cafe space, employment and potential health care facilities brought together in a new nucleated heart and set within a high quality public realm designed to enhance the distinctiveness and character of the village. New infrastructure improvements including off street centralised parking, traffic calming measures and improved footpath and cycleways will significantly improve the street scene.

A new heart for Hardwick village

Existing community facilities Expanded village centre Employment Green links 00

### A new heart for Hardwick village

4 New community facilities including health care facilities **1** Mixed housing tenures and typologies 2 Existing retail unit on Cambridge Road **5** New retail and cafe / restaurant space **6** Direct green links to the new country park and central green space 8 New off highway parking for improved village centre

### Diversifying the village community

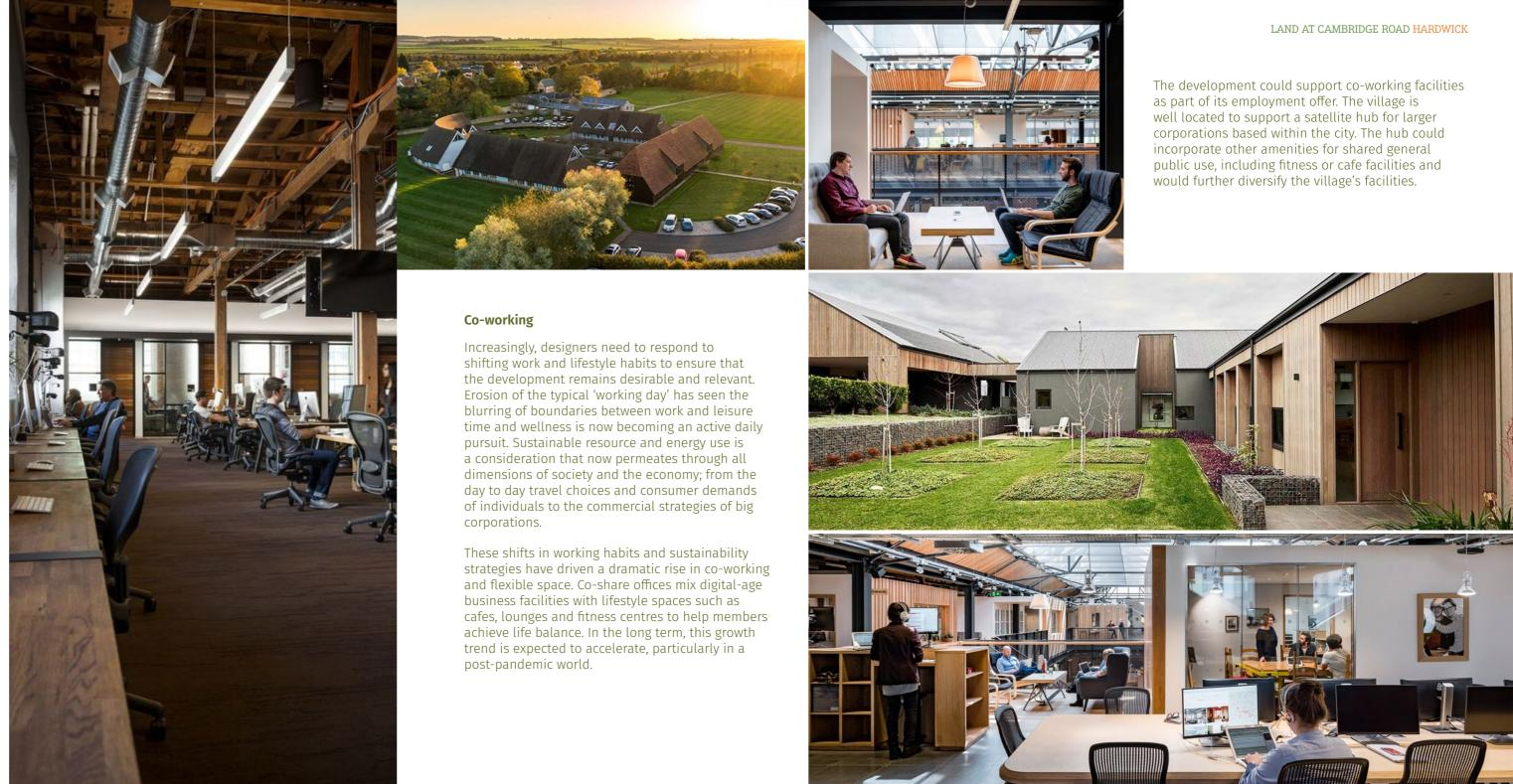
The existing employment offer in the village is very limited and so, despite a growing community, the majority of the working population commute by car or bus to nearby employment centres. Hardwick also has an aging demographic. The result is that the village lacks activity and vibrancy during the day.

Improving both the facilities and employment provision within the village is intended to address this imbalance. The development would achieve a sufficient critical mass to generate and maintain employment provision of Use Class E. The mixed use village centre would be in excess of 1ha located on Cambridge Road as part of a multi-use extension to the existing facilities.

Currently, the masterplan makes provision for a mixed use village centre. This would provide sufficient floor space and flexibility to allow for an evolving and growing range of facilities according to future need. Transport patterns, lifestyle needs and now the demands for flexible working are fast moving shifts in current socio-economic trends which demand flexibility of built form, access, servicing and amenities.

Indeed, the development is of sufficient size to achieve the requisite critical mass to support facilities of this kind. Achieving this quantum, and the delivery of new employment and community amenities has been balanced against the potential effects on the

local environment and the sites potential to deliver significant new areas of open space to address the villages current deficiencies. The use of the site is entirely appropriate, without being overdeveloped, but, importantly, will result in invaluable improvements to the village community.



### Low traffic and walkable neighbourhoods

Our vision is to create an integrated and well connected neighbourhood that is in harmony with its natural setting.

The mobility strategy will seek to create quiet and safe streets by restricting and disassociating parking from the home, extensive networks of cycle and pedestrian routes to the village facilities and harnessing the excellent public transport links to Cambridge.

Naturalised green space will permeate through the development connecting the new and existing neighbourhood with the open countryside. Networks of quiet green streets will create doorstep spaces for safe play and social interaction.

Importantly, the built infrastructure should be flexible, allowing for further reductions in parking, adaptability to more efficient or novel car charging technologies or provisions for autonomous vehicle hubs. Concepts will explore likely shifts in lifestyle or transport habits and potential opportunities for further urban greening and public amenities that may reveal themselves over the lifetime of the new local plan.









- **Prioritising cycling and walking** including a centralised community centre and a network of connected, flexible community spaces including gardens, orchards and hubs ensuring cohesion at all levels of the community from the individual street to the wider village.
- **Community hubs** including a centralised community centre and a network of connected small community gardens, orchards and hubs ensuring cohesion at all levels of the community from the individual street to the wider village.
- **Low car development.** All homes to be provided with infrastructure smart EV charger points in compliance with the Automated and Electric vehicle bill.

### Edible landscapes and urban greening

to achieve social mixing and foster social inclusions and mobility. Vertical on plot gardens, small community garden clusters and centralised hubs for education and propagation of ideas and plants.

### Natural capital gains

The vision seeks to ensure that the structure and diversity of the site's natural resources, including air quality, hydrology, geology and habitats, function holistically with the greatest realisable and definitive capital gains for the local and wider communities.

Ultimately, our aim is to create an environment which makes the most positive and unique contribution to the wellbeing of the community.

Our concept explores a framework and sets principles which could make these aims achievable through habitat connectivity, complementary and contiguous green infrastructure legibility and preservation and enhancement of existing site resources.

As a landscape and ecologically-led scheme, the green infrastructure network would be a vital element of the proposed design. The elements of the landscape scheme come together to create a neighbourhood that reflects the site's edge of settlement location and the importance of its interface with the open landscape.



### The vision 5.0

### Delivering the aims of the GCP Green Infrastructure Strategy

The development strategy is underpinned by a comprehensive assessment of the local landscape, townscape and settlement pattern and an analysis of the site's contribution to local and national green belt purposes. The key principle aims of the landscape strategy are:

- Preserve the open rural landscape setting of the Gault Clay plateau.
- Constrain development to the level plateau, consistent with the wider settled plateau settlement pattern, and avoiding the exposed dip slope.
- Create strong defensible boundary to the new settlement edge.
- Create a soft interface between urban townscape and rural landscape, replicating the existing eastern settlement edge.
- Address deficiencies across all public open space typologies.
- Deliver and contribute to the aims of the GCP's Green Infrastructure Strategy.
- Deliver significant benefits compensating for the loss of green belt including significant biodiversity net gains.





### Accessible woodland

Delivering a significant area of new accessible broadleaved woodland and contributing to the GCP GI strategy theme 'West Cambridge Woodlands' while forming a new strong defensible boundary to the eastern edge of Hardwick.





### Additional Sports facilities

Expansion east of the existing formal sports facilities, located centrally within the village and providing sufficient provision to meet the needs of the new population and addressing the deficit across Hardwick.



#### Community gardens and allotments

Offering a more diversified range of allotments, community gardens and orchards to form a necklace of productive gardens throughout the new development and improving accessibility and reducing the deficit across the village.

### Informal open space / Semi-natural Greenspace

The principle open space within the new development will been an expansive area of new country parklands. Due to its size and edge of countryside location this will become a destination in its own right and within easy walking distance of the entire village.

#### Extensive playable landscapes

Providing a more diverse range and network of equipped, formal and informal play spaces comprising two principle LEAPs and a series of smaller LAPs and natural play areas for all age groups.



London 23 Heddon Street London W1B 4BD

Birmingham Enterprise House 115 Edmund Street Birmingham B3 2HJ

Bournemouth Everdene House Deansleigh Road Bournemouth BH7 7DU

Telephone 0203 664 6755 Email enquiries@torltd.co.uk www.torltd.co.uk



© Terence O'Rourke Ltd 2021 Document designed by Terence O'Rourke Ltd